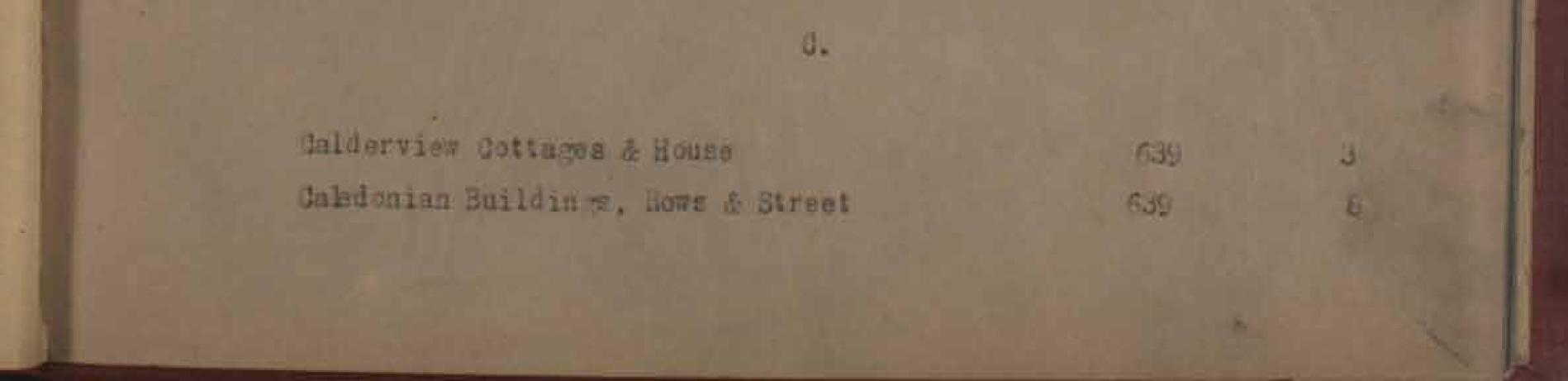



| Baillie's Court & Square | 639 | а |
|---|------|----|
| Bain's Land (Melville Drive) | 639 | 1 |
| Baird's Land | 639 | 16 |
| Bankbead How & Torkmen's Houses 1-3 (inc) | 639 | 14 |
| Helbaven Gamesseperts Houses 182 | 635 | 14 |
| Belhaven Old Bow | 639 | 32 |
| Borland's House | (53S | 33 |
| Borland's Land (Robberhall E ad) | F39 | 11 |
| Braidhurst Coal Pits & Old Hows | 639 | 8 |
| Brandon Dottage | 639 | 6 |
| Brandon Street | 639 | 1 |
| Bridge Street | 639 | 6 |
| Braomside | 639 | 10 |
| Brown Flags | 639 | 4 |
| Burngrange Lodge | 639 | 13 |
| | | |



| 2. | | |
|---|-----------|---------|
| Street, etc. | Reg. Dist | t. No. |
| | | |
| | | |
| Camp Bridge, Street & Coal Pits | 639 | 10 |
| Carfin Lodge | 639 | 14 |
| Chemical Torks | 639 | 2 |
| Sottages (Graigneuk) | 639 | 11 |
| Coursington Farm & Water Engine | 639 | 14 |
| Coursington Road | 639 | 3 |
| Coursington Street | 639 | 2 |
| Cowlets Row & Square | 639 | 11 |
| Crai meuk | 639 | 11 & 12 |
| Craigneux Cottage & Store House | 639 | 12 |
| Grosshill House (Brandon Street) | 639 | |
| Crosshill Street | 639 | 1 & 9 |
| Grosslone Cotlage (Brandon Street) | 639 | |
| Grossione Cottage (Windmillhill Street) | 639 | 9 |
| Gunningair | 639 | 10 |
| | | |

| D. | | |
|---------------------------------------|------|-----|
| Dalziel Farm, House, North Lodge, etc | 635 | 1.3 |
| Dalsiel Manse | 639 | 3 |
| Dalsiel Manse Gardens & Bothy | 635 | 10 |
| Dalziel Street | 639 | 2 |
| Davidson's Land (Merry Street) | 639 | 1 |
| Donald's Land | -639 | 11 |
| Draffan Bank (Merry Street) | 639 | 3 |
| Duke Street | 639 | 6 |



| Straat, ate. | Reg.Dist. | No | |
|---|-----------|-----|--|
| | | | |
| | | | |
| Flemiagton Farm. Bridge Cottages & Railway Row | 639 | 14 | |
| Flemington Cottage & Row (Robberhall Row) | 639 | 11 | |
| Gamekeeperts Lodge (Dalziel House) | 639 | 13 | |
| Garibaldi Square | 639 | 12 | |
| Gas Norks Cottage | 639 | 3 | |
| Gasworks Cottages (Glasgow Iron Co.) | 639 | 6 | |
| Glasgow iron do's Water Magine | 639 | 8 | |
| Glenenira Lodre & Gate House | 6.0 | 3.4 | |

| Hiencalra Louge & Gale House | 6.49 | 14 |
|------------------------------|------|----|
| Glencleland Hamlet | 639 | 34 |
| Glenhead, & damp | 635 | 10 |
| Wieve's Lund (Park Street) | 639 | 1 |

Η.

| Hill Street | 7139 | 1 |
|------------------------------------|------|----|
| Holm Forge | 639 | b |
| Hope Street | 639 | 4 |
| Horn's Lant | 639 | 11 |
| Hospital Buildings (Parkhead Road) | 639 | 10 |
| Hotel - Royal (Brandon Street) | 635 | 1 |



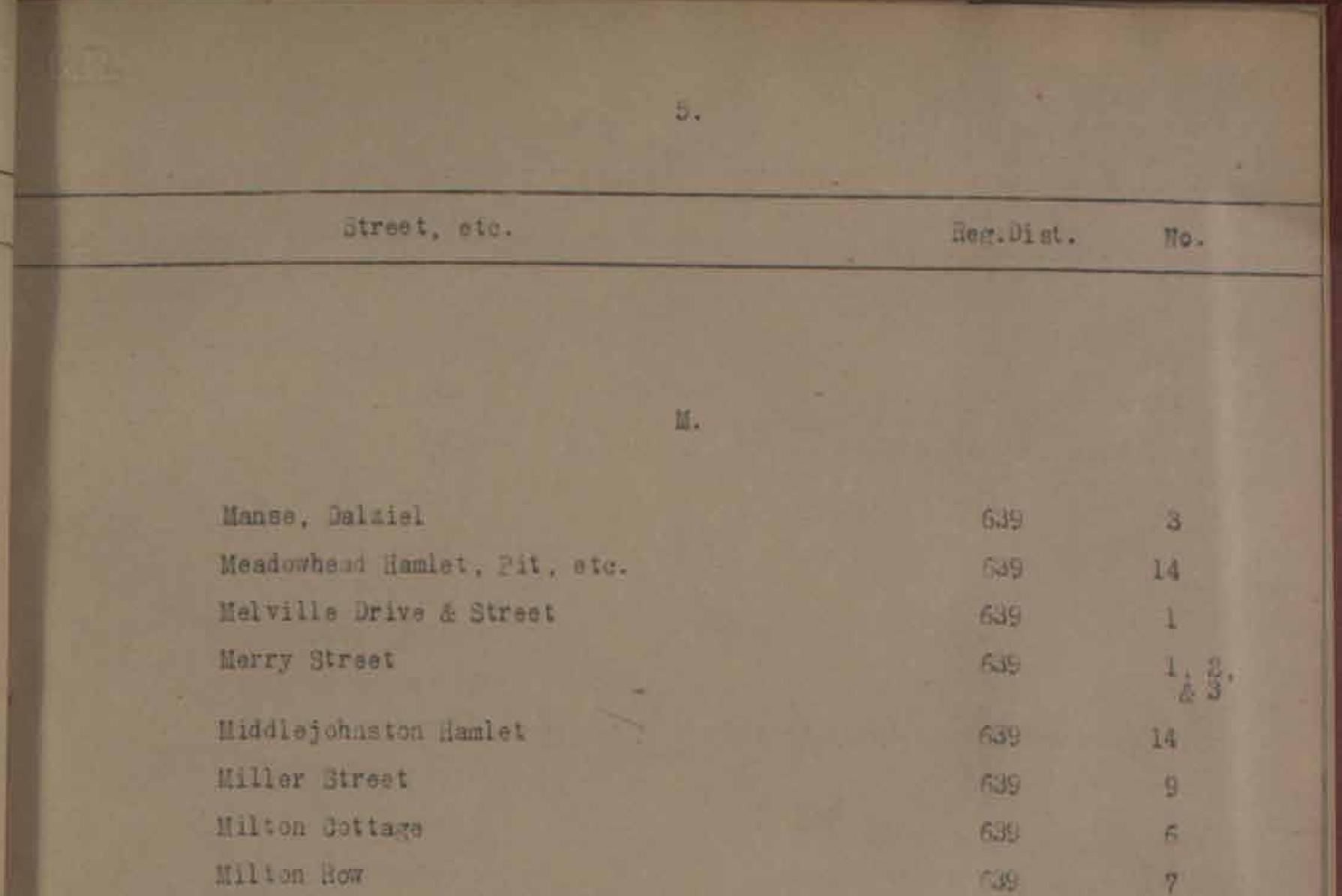
| Street, etc. | Reg.Dist. | No. | |
|--|-----------|-----|--|
| | | | |
| | | | |
| Institution: Motherwell Combination Poorhouse. | 635 | 1 | |
| Institution: Parkhead Road Hospital | 649 | 10 | |
| Iron Works, Motherwell | 639 | 6 | |
| | | | |
| | | | |
| | | | |

Kinneygair Kirk Street Kirkland Land & Row Kirkwood Place 639 6 639 10 639 5 639 12 639 12

Lady Smily Fit 639 13 Leslie Street 639 283 Level Grossing House (Meadowhead) A39 14 Level Crossing House (Wellington Pit) 639 14 Little Samieside How 639 11 Lochend 639 9 Loman's Lodge & Rows 639 8

L .-






| Milton Street | 639 | 5 & 6 |
|----------------------------------|------|-------|
| Mitchell's Square | 639 | 12 |
| Motherwell Goal Pits (North) | 639. | 8 |
| Motherwell Combination Poorhouse | 639 | 1 |
| Motherwell Mill | 639 | 8 |
| Muir Street | (539 | 4 & 7 |
| McAntrew's Row | 639 | 11. |

N.

Netherjohnston Farm Yorth Motherwall Jarm & Goal Pits 639 14 639 8




| Street, etc. | Heg.Dist. | No. |
|---------------------------------------|-----------|-------|
| | | |
| old Raw | 639 | 12 |
| Overjohnston Farm & Houses | 639 | 14 |
| | | |
| | | |
| Park Gottage (Windmillbill Street) | 639 | 9 |
| Park Place & Cottane | 639 | 1 |
| Park Street | 639 | 1 & 2 |
| Parkhead, Road, Cotters & Farm | 639 | 10 |
| Parkneak Place & Cottage | 639 | 7 |
| Paterson Street | 639 | 7 |
| Pointsman's House (Galedonian Street) | 639 | 8 |
| Poorhouse, Motherwell Combination | 639 | 1 |
| Princes Street | 639 | 6 |

| quarry | Road | S. | Street |
|--------|--------|-----|--------|
| laarry | hall . | str | eet |
| Jueen | Street | £ | |

RHS

2.



| 7. | | |
|---|------------|---------|
| Street, etc. | Reg. Dist. | No. |
| Humblingsynes, & Farm | 6.19 | 12 |
| S. | | |
| St. John's Square | 639 | 5 |
| St. John Square (Hair Street) | 639 | 7 |
| St. Vincent Place | 639 | 4 |
| Schoolhouse (Muir Street) | 639 | 7 |
| Scott Row. | 639 | 12 |
| Scott's Place | 639 | 7 |
| Shieldmuir Jottages, inglish Hows & Pit | 639 | 12 & 13 |
| Shields fit & Farm | 639 | 13 |
| Smith's wand | 639 | з |
| Star Inn (Windmillbill street) | 639 | 9 |
| Station Master's House | 639 | 1 |
| Summerlee Land | 639 | 11 |
| Summerlee Red Row & Nee How | 639 | 12 |
| Sunnieside Row, Little | 639 | 11. |
| Sunnyside How | 639 | 11 |

Τ.

U.


Toll Bar (Windmillbill Street)

9

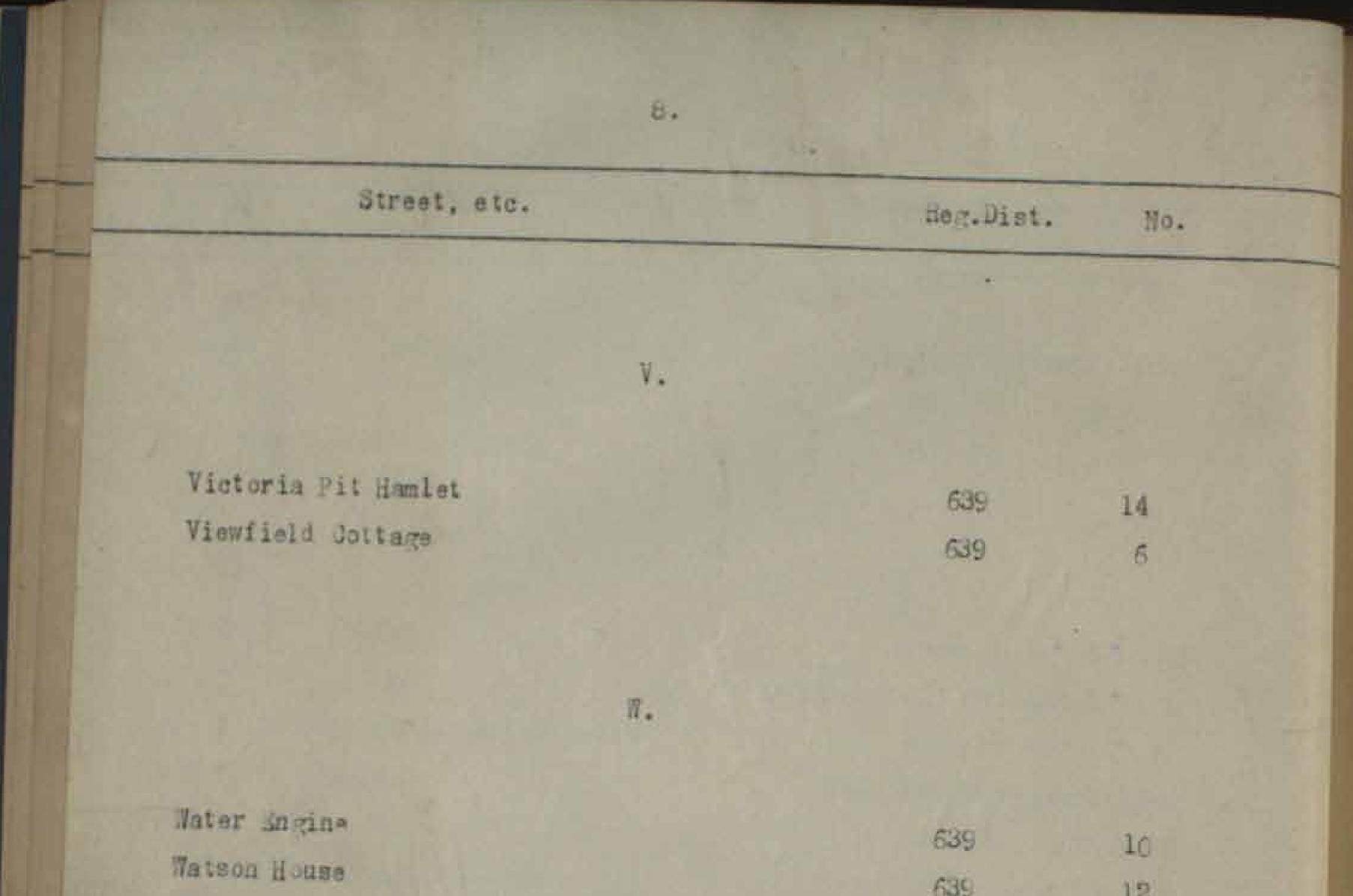
2

639

6.39







| | 635 | 12 |
|--|-----|---------------|
| Watson's Old Row | 639 | 12 |
| Wellington Jottage | 639 | 11 |
| Wellington Fit - Workmen's Houses | 639 | 14 |
| Windmillhill | 639 | 9 |
| Windmillbill Street | 639 | 1. 9. & 10 |
| Wishaw Coal Co's Pit | 639 | 10 |
| Wishaw House Gate House | 639 | 14 |
| Woodlee Cottage | 639 | 12 |
| Woodruff Sottage (Windmillhill Street) | 639 | 9 |

