| 1. | | CADDER. 190/ Cast & West Dist | |
|-----------------------------------|-------------------|----------------------------------|----------|
| Street, etc., | Rog. Dist. | No. | HAN |
| Adamswell Farm House Airdrie Road | 6264(2) | 1 | ICK |
| Afton | | 4 | 2 1 A |
| Albert Cot. | | 2 | 334 |
| Albert Rd., Bower Cott. | 6260 1 | 5 | - |
| Albert Rd., Glenlead | | 5 | and the |
| Albert Rd., Mahratta Cott. | | 5 | in rison |
| Albert Rd., The Lindens | | 5 | |
| Alexandra Cott. | 6264(2) | 4 | No. No. |
| Alexandra Rd., Bellradya | 6265.1 | 5 | CHICA |
| Alexandra Rd., Messgal | | 5 | - |
| Alexandra Terrace (12-16) | 17 | 5 | |
| Alvine Cottage | 6264(2) | 5 | |
| Ann Cottage | 2" | 2 | |
| Annfield | 626a ¹ | 4 | |
| Ardenmohr | 626A(2) | 4 | |
| Ashburn | 626a ¹ | 4 | |
| Ashfield | 6264(2) | 4 | |
| Ashles | | 4 | |
| Auchinairn Cottage | 626a ¹ | 6 | |
| Auchinairn Farm | | 6 | |
| Auchinairn House | | 7 | |
| Auchinsizn Ed. (73-193) | | 6 | |
| Auchindrn Road 94-194 | | 7 | |
| Auchinaira Schoolhouse | | 6 | |
| Auchingree | 6264(2) | 5 | |
| Auchinlook Farm | 626a ¹ | 1 7 | |
| Auchinloch House | 6264(2) | 5 | |
| Auchinloch Rd., Ardmore | 626a ¹ | 5 | |
| Auchinloch Rd., Beechmount | | 5 | |
| | | | |

Auchinloch Hd., Beechwood

Auchinloch Rd., Birdston Ville

Auchinloch Hd., Burnbrae

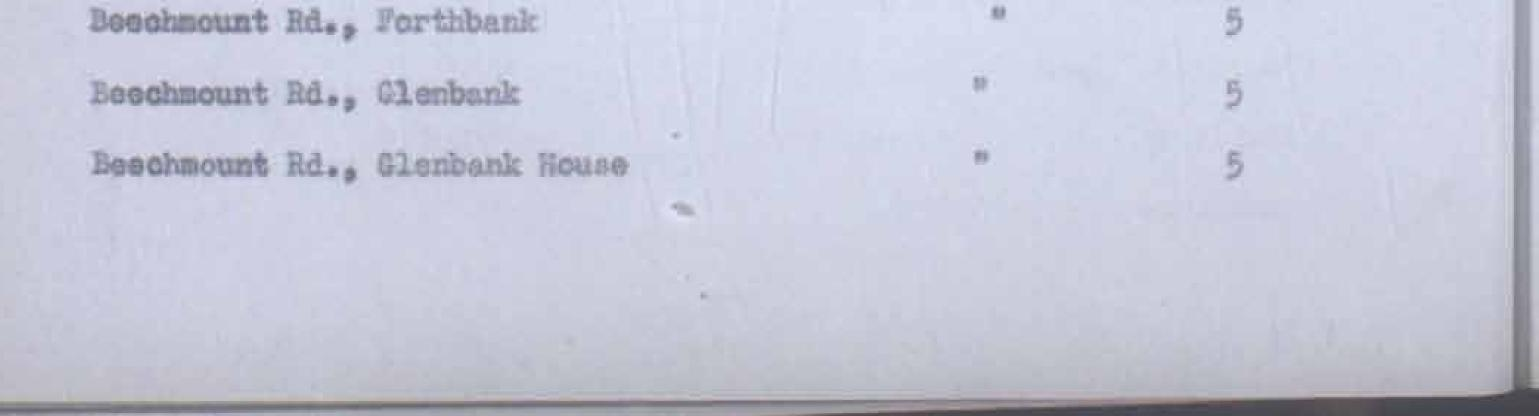
| | 2. | | |
|--------------------------------|-------------------|-----|--|
| Street etc., | Reg. Dist. | Noe | |
| Auchinloch Rd., Crusnoch | 626a ¹ | 5 | |
| Auchinloch Ed., Elmbank | | 5 | |
| Auchinloch Rd., Glenarg | | 5 | |
| Auchinloch Rd., Glenbank | | 5 | |
| Auchinloch Rd., Hollies | | 5 | |
| Auchinloch Rd., Holy Lodge | 8. | 5 | |
| Auchinloch Rd., Medowview | | 5 | |
| Auchinloch Rd., Rosebank | | 5. | |
| Auchinloch Rd., Hosebank House | | 5 | |
| Auchinloch Rd., Thistle Bank | | 5 | |
| Augheuglach Farm | 626A(2) | 4 | |
| Avenuehead Farm House | * | 4 | |
| Avenuchead Cottages | 22 | 4 | |

 \tilde{l}_{ℓ}


 $l_{\rm F}$

 $l_{\rm p}$

| | B. | |
|---|---------------------------|-------------------|
| | Ballimore Bldgs. | 19 |
| | Balnagown | |
| | Balornock Old Pits | 626a ⁴ |
| | Bankier Row | 626A(2) |
| | Barrs Farm House | 12 |
| | Bearhill Farm | 626a ¹ |
| | Bearyards | * |
| | Bearyards Farm | 11 |
| | Bedley Cottage | 6264(2) |
| | Bedlay House | |
| ĥ | Bedlay Offices | 626A(2) |
| | Beechbank | 91 |
| | Beechmount | 626a ¹ |
| | Beechmount Rd. Cottages | 12 |
| | Beechmount Rd., Bunrowan | 67. |
| | Remainment T.S. Remaining | |



| Streut etc., | Reg. Dist. | No. | |
|----------------------------------|-------------------|-----|--|
| | | | |
| Beechwood Villa | 626A(2) | 4 | |
| Bellfield | 28 | 5 | |
| Benbecula | * | 2 | |
| Bonview | | 2 | |
| Benview Terrace, Hain Street 1-3 | 626a ¹ | 6 | |
| Berry Knowe | 526A(2) | 5 | |
| Besseville | 17 | 4 | |
| Birch Cott. | | 4 | |
| Blackhill Farm | 626a ⁴ | 1 | |
| Blacklands Farm | 626A(2) | 5 | |
| Blackmount | 626a ¹ | 4 | |
| Blairvaka | | 4 | |
| Boghead Farm | | 2 | |
| Bogside Yaxm | | 7 | |
| Bogton Farm | | 2 | |
| Bogton Farm Cottages | 2 | 2 | |
| Bathfin Cottage | 626A(2) | 1 | |
| Bothlyn House | | 32 | |
| Bousted Cot. | | 2 | |
| Braefoot Cottage | 626a ¹ | 6 | |
| Brick Torks Rd., 1-3 | 6264(2) | 31 | |
| Brick Works Square 1-60 | | 31 | |
| Bridgend | | 1 | |
| Bridgend Cottage | | 4 | |
| Broanknowes | | 5 | |
| Broomknowes Cottage | | 5 | |
| Broomknowes Farm | | 5 | |
| Broomlands | | 4 | |



| Street etc., | | Reg. Dist. | No. |
|-------------------------|--------|---------------------------------|-----|
| Buchley Farm and Cottag | 08 | 626a ¹ | 1 |
| Burnbank Terrace | (1-14) | | 5 |
| Burnbrae Farm | | 626A(2) | 5 |
| Burnside Cottage | | 626 ^{A(2)} | 31 |
| Burnside Flace | | 626a ¹ | 3 |
| Burnside Villa | | | 3 |
| C. Cadder | | - | 2 |
| Cadder Gardens | | | 2 |
| Cadder Nese Mill | | 626 ¹ a ¹ | 2 |
| Gadder Farish Manse | | 626a ¹ | 2 |
| Caledonian Cottage | | 626 ^A (2) | 31 |
| Campsie View | | | 4 |

5

2

2

2

32

32

2

2

2

2

4

5

A REAL PROPERTY OF LAND 125 Canal Side 6261(2) Cardyles 626a¹ Cawder Cottage 11 Cawder House 15 Cometery 6261(2) Chapmans Buildings Chapmans Land 22 Chryston Public School 17 Chryston Fublic School House (uncocupied) 12 Chryston R. D. F.C. Manse 11 Chryston Rd., U.F.C. Manse 626a¹ Cleddens House and Farm 6264(2) Cleddews Farm House 11 Cleddews House 25 Closefoot (Burnbras Road) 22. Coach House Gartferry



| 5. | | | |
|-----------------------------------|--|-----|-----------|
| Street, etc., | Reg. Dist. | No. | |
| Craigenbay | 626 ^A (2) | 1 | |
| Graigenbay Cottages | 626 ^A (2) 626 ^A (2) | 1 | |
| Craigieles Toes; | | 4 | |
| Craigmillar House Cresshill Rd. 1 | enzie. | 5 | |
| Croftfoot Cotteges | - | 32 | Part Part |
| Grof't Foot Farm | 17 | 32 | |
| Crofthead Farm and Cottage | 626a ¹ | 2 | |
| Gross Ford | 626 ^A (2) | 4 | |
| Grosshill Farm | 626s ¹ | 2 | |
| Crow Row 1-9 | 6261(2) | 4 | |
| Crowhill Cottages | 626a ⁴ | 3 | |
| Growhill Dairy | | 4 | |
| Growhill Road (15-59) | | 4 | |

2

Z


2

2

2

2

Crowhill Rd., Muispark Terrade 12 626^A(2) Cumbernauld Riice Station Cumbernsuld Rd.s.s. 11 Cumbernauld Rd., Cliffvals 15 Cumbernauld Hd., Elleralie 22 Cumbernauld Rds, Norwood 12 Daisybank 12 Deisy-Bank 5 25 Davidston Farm 18 5 Devonbank Villa -11 Ŀ Edstillery Cottages (45) 15 4 Distillery House 11 4 Doigs Land 11 2 Double Cottage uncoupied (2B) 11 64 Double Rew 11 4 DRUMBOTTIC Develottle Farm 626n 7 6264(2) Drumosvil Cottages




| | 6. | | |
|-----------------------------------|---|-----|--|
| Streets, etc., | Reg. Dist. | No. | |
| Drumoavil Lodge | 626 ^{A(2)} | 1 | |
| Drumoavil Rd. Ctge. | | 32 | |
| Drumsack | | 5 | |
| Dryfield | 626a ¹ | 2 | |
| Dunallan | 626 ^{A(2)} | 4 | |
| Dunaskin | * | 4 | |
| Duneden | | 2 | |
| Dunira | - | 4 | |
| B. | | | |
| East Grosshill Farm | 626n ¹ 626 ¹ (2) | 2 | |
| East Muckeroft Farm | 626 | 1 5 | |
| Easter Auchinloch Farm | 626a ¹ | 2 | |
| Easter Balmuildy Farm and Cottage | 8288 | 5 | |
| Easter Cadder Farm | | ~ | |

REPLEI CHORD. DUIL Edenbank Eden Villa Edward Place Elgin Villa Ellensles Elliesland Einbank Elmwood Esslemont Ethel Cottage Y. Farm Bridge Fernbank Ferndale Villa Firpark Firr Knowe

1000

-



| 7. | | |
|--------------------------------|-------------------|-----|
| Street, etc. | Reg. Dist. | No. |
| Precland | 626a ¹ | 4 |
| G. | | |
| Gaitloch Cottages | # 2 | 32 |
| Gardeners Cottage | * 1 | 5 |
| Garfield House | * 2 | 4 |
| Garnkirk Coachmans House | * | 5 |
| " Gardnare House | e | 5 |
| " House (unoce.) | | 5 |
| " Lodge | | 4 |
| " Stables | n | 5 |
| Garnqueen Cottage | er | 32 |
| " Faim | | 32 |
| · Hill | 20. | 32 |
| " Main Street | ** | 32 |
| " Public House | | 32 |
| " Rå. | | 32 |
| " " Otge. | | 32 |
| " Square | | 32 |
| Garteesh Brick Works Sgr. 1-23 | | 31 |
| " Farm | | 32 |
| " House | * | 31 |
| " Kingshill Cottages | | 32 |
| " Public School | | 31 |
| Gartferry House | | 1 |
| " Mains Farm | | 1 |
| " Rd. Ogilvies Land | -11 | 2 |
| " Rd. Rosevalo | | 2 |
| Gartloch Asylum & Hosp. | | 6 |
| Gartmore | | 4 |




| Street, etc. | Reg. Dis | st. No. |
|---------------------------|-------------------|---------|
| Glasgow Convalescent Home | 626a ² | 2 5 |
| " Road Bridge | | 2 |
| " " Gadloch Farm | п | 5 |
| Glassford Cott. | | 2 4 |
| Glaudhall | | 2 |
| n Cott. | | 2 |
| Clen Cottage | | 5 |
| | -10 " ; | 1 5 |
| Glencoe | | 2 2 |
| | | 4 |
| Clencaeran | | 4 |
| Glenfarg | 81 | 4 |
| Glennorag | 6 | 4 |
| Gowanbank | | 1 4 |
| Grafton Villa | | 2 4 |
| Greenhill Farm | | 32 |
| " Lodge | | 32 |
| Greenlea Cottage | n | 5 |
| Grove Cottage | | 1 6 |
| Grove Park, Alderside | 59 | 5 |
| " " Anhburn | 17 | 5 |
| " " Hagelwood | | 5 |
| " " Caklea | | 5 |
| * * Rosebank | | 5 |
| " " The Elms | | 5 |
| " " The Firs | | 5 |
| " " The Hollies | | 5 |
| " " The Pines | | 5 |
| n n Thormood | | 5 |

ĸ



| Streat, atc., | Reg. Dist. | lio. | |
|-------------------------------|-------------------|------|--|
| Hawthorn Cottage | 626a ¹ | 6 | |
| Hawthornbank | | 4 | |
| Hazelbank | 6264(2) | 2 | |
| Heathbank | 626a ¹ | 4 | |
| Heatherbank Cott. | 6264(2) | 4 | |
| Heathfield Cottages | | 31 | |
| Reathfield Farm | - | 31 | |
| Heathfield Moss Cottages | | 31 | |
| Helen Bank | - | 2 | |
| Helenlea | | 2 | |
| Helenslea, Auchinairn | 626a ¹ | 7 | |
| Herriot Hd., Besconsfield | | 5 | |
| Herrict Rd., Carrington Lodge | - | 5 | |

Herriot Rd., Craigard Herriot Rd., Glenhead Herriot Hd., Moray Bank Herriot Rd., Rubinslaw Herriot Rd., Segton Villa Herriot Ed., Warwick Croft. High Row High Row Highfield Hill Farm Hillhead Hillhead and Robroyston Hilton Cottages Hilton Farm and Cottages Holms Farm Holms Lodge Holmshaw



| Street, Stars | | Bag. Mat. | Πa. |
|-------------------------|-----------|---------------------|-----|
| Sege 3533 | | 625 ⁴⁽²⁾ | 4 |
| Hernahd 11 | | | 5 |
| Hoynd 22 Gattages | | | 32 |
| Southill Form | | | 32 |
| Bungryside Bridge | | 606a. ¹ | 2 |
| iortershill Form and St | 10.00 | | |
| funtarshill Lodge | | | 6 |
| In | | | |
| Inchinelity Bead | (132-136) | | |
| Indigertle | | 626a. ⁴ | 2 |
| trun Tarks System | 1-38 | 6264(2) | 39 |
| my Bank | | | 4 |
| wy Bank, Authinsira Ri | | | 6 |


Ingdane

Insville.

Sec.

Jame Villa Jellyhill Rown and Cottagen Jellyhill Rown (100-130) Johnstons Cottage Johnstons Rorn Johnstons Rarn Lin Ka


Recours Avenue Recours Lodge Mirition of Cadder: Recomming Cottage





(4)

| 11. | | | |
|---------------------------------------|----------------------|------|-----|
| Street, atc., | Reg. Dist. | No.e | |
| Langdals Farm House | 626 ^{A(2)} | 1 | |
| Landrigg Farm | | 5 | |
| Langley | | 2 | |
| Languuirhead | | 5 | |
| Laurelbank | 6250 | 4 | |
| Laurelgrave | 526 ^m (2) | | - A |
| Law Row 1-18 | | 4 | |
| Leokothill | | - | |
| Leckethill Cottages | | | |
| Leokethill Farm House | | | |
| leiterallan | | 4 | |
| Leoville | 6265 | 3 | |
| Lethans Land | 625 ^A (2) | 2 | |
| 1313ybank | 626n ¹ | 4 | |
| idly Onk | | 6 | |
| lillyvale | 625 (2) | 2 | |
| Idme Cottages | | 4 | |
| Linösajbeg | | 5 | |
| Lindsaybag Nouse | | 5 | |
| Littlehill Farm | 6265 | 7 | |
| Littlehill Farm and Floughman's Cott. | | 2 | |
| Idtilehill Poultry Fare | | 7 | |
| Lochenő Cottage | 6254(2) | 31 | |
| Lonhand House | | 31 | |
| Loub Fars | 626n ¹ | -2 | |
| Loohfaulds (13-56) | | | |
| Loohfuulds Farm and Dottages | | 11 | |
| Lochfmilds Schoolhouse | | 1 | |
| Loohgrog Dars and Cottage | | 2 | |
| Lochryan | 626 ^A (2) | | |




| Lochview Cottage 626 ¹ (2) 3 ¹ Lochview Terrace " 3 ¹ Lochview Villa " 3 ¹ Lodone " 4 Lorne Tavern (unco.) 626a ¹ 6 Lumloch Cottages and Farm " 7 Lyndhurst 626 ^A (2) 4 N. " 2 Main Street, 1-35<" 5 Main Street 25034 626a ¹ 6 Main Street (34-140)<" 3 | Street etc., | | Reg. Dist. | Nos | |
|---|------------------|--------------------|----------------------|-----|--|
| Lochview Terrace " 3 ¹ Lochview Villa " 3 ¹ Lodone " 4 Lorne Tavern (unco.) 626a ¹ 6 Lumloch Cottages and Farm " 7 Lyndhurst 626 ^{A(2)} 4 N. Nain Street, 1-35 " 2 Main Street, 1-35 " 5 | Loohview Cottage | | 626 ^A (2) | 31 | |
| Lochview Villa * 3 ¹ Lodone * 4 Lorne Tavern (unco.) 626a ¹ 6 Lumloch Cottages and Farm * 7 Lyndhurst 626 ^{A(2)} 4 N. Nain Street, 1-35 * 2 Main Street, 28034 626a ¹ 6 | | | R | 31 | |
| Lodone " 4 Lorne Tavern (unco.) 626a ¹ 6 Lumloch Cottages and Farm " 7 Lyndhurst 626 ^{A(2)} 4 N. Nain Street, 1-35 " 2 Main Street, 1-35 " 5 Kain Street 28034 626a ¹ 6 | | | | 31 | |
| Lorne Tavern (unco.) 626a ¹ 6 Lunloch Cottages and Farm 7 Lyndhurst 626 ^{A(2)} 4 N. Nain St., 2 Main Street, 1-35 5 Main Street, 28034 626a ¹ 6 | | | | 4 | |
| Lumloch Cottages and Farm " 7 Lyndhurst 626 ^{A(2)} 4 N. Nain Street, 1-35 " 2 Main Street 28034 626a ¹ 6 | | Y | 626a ¹ | 6 | |
| Lyndhurst 626 ^{A(2)} 4 N. Nain St., " 2 Nain Street, 1-35 " 5 Nain Street 28034 626a ¹ 6 | | | #1 | 7 | |
| Main Street, 1-35 " 2 Main Street, 1-35 " 5 Main Street 28034 626a ¹ 6 | | | 626 ^{A(2)} | 4 | |
| Main Street, 1-35 " 5 Main Street 28034 626a ¹ 6 | N.* | | | | |
| Main Street 28034 626a ¹ 6 | Main St., | | | 2 | |
| | Main Street, | 1-35 | 8 | 5 | |
| Main Street (34-140) " 3 | Main Street | 28 0 34 | 626a ¹ | 6 | |
| | Main Street | (34-140) | | 3 | |
| | | | (acA(2) | | |

Main St., Avon Place Main St., Baxters House Main St., Compsie View Main St., Campsie View Cottages Main St., Chrystan Inn Main St., Chryston P. Church Main St. Cottage Main Street, Growhill Cottage Main St., Dougalls Land Main St. Helenvale Main Street, Huntershill Quarry Main St. Ivy Cotts. Main St., Mirk Place Main St., Manse View Main St., McNaughtons Bldgs. Main Stap McNaughtons Land Main St. Ochil View

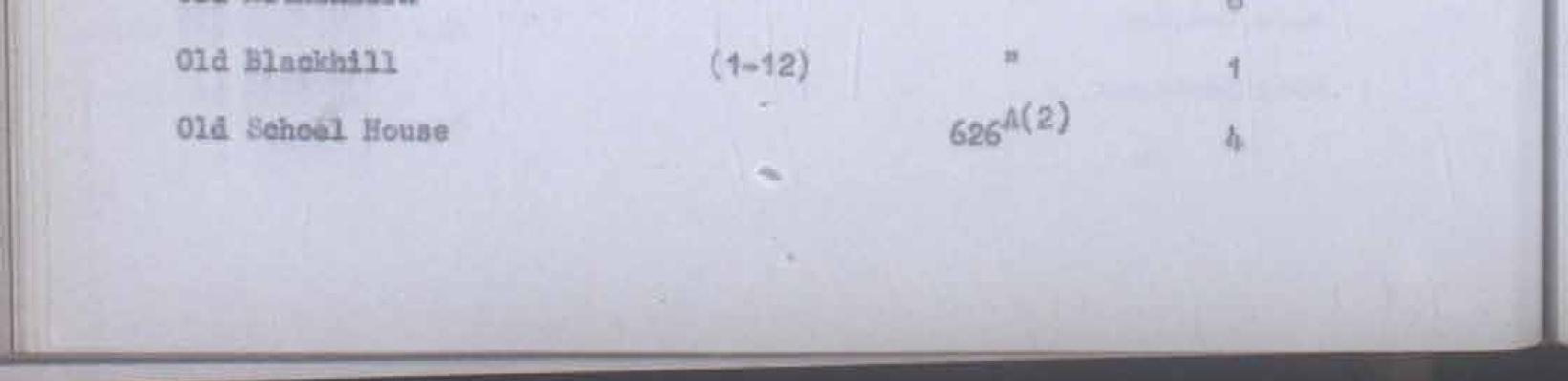


| Street, etc., | Reg. Mat. | Noe | |
|---------------------------------------|----------------------|----------------|-----------------|
| Main St., Shaws Land | 626 ^{A(2)} | 2 | HIM |
| Main St., U.F. Church | | 2 | - R |
| Main St. West End Cottages | a | 2 | 11 |
| Mallinburn | | 1 | 2,3 |
| Mallins Bldgs. | | 3 ² | |
| Mallins Farm Cumbernauld Rd. , | 8 | 1 | AIC . |
| Mallins Land | | 32 | Sol and |
| Manfield | 11 | 2 | |
| Mary Stewan Uncocupied | 71 | 4 | - MARINA |
| Maryville | n. | 4 | KINZALIA |
| Mavis Valley (76-208) | 626a ¹ | 1 | - Par |
| Maxwell Cottage | 626 ^A (2) | 4 | |
| Hayfield. | 626a ¹ | 4 | |
| Mayfield Villa | 626 ^A (2) | 4 | |
| Meigle Cott. | | 4 | |
| Heiklehill | 6.260 | 2 | |
| Merlewood | 6264(2) | 4 | |
| Midton Farm House | | \$. | |
| Millarsneuk House | 9 | 1 | |
| Millbrae Farm | R | 2 | |
| Millbras House | | 2 | |
| Hillersneuk Farm | 10 | 5 | |
| Mill House Bridgend | 8 | 1 | |
| Nodel Lodging House (Moodie's burn) | | 1 | |
| Nollnhillhead Farm House Airdrie Road | 12 | 1 | |
| Moodies burn | | .1 | |
| Moodies burn Cottage. | | 1 | |
| ligrk brae Cottage | | 4 | |
| Morris Flace 1-14 | | 3 ² | |
| Mossbank Cottages | | 32 | |
| Moss Cottage | 626a ¹ | 2 | |



| Street etc., | | Reg. Dist. | No. | |
|--------------------------|-----------|----------------------|-----|--|
| | | A(2) | | |
| Mossgiel | | 626 ^{A(2)} | 4 | |
| Nossaide Cottga. | | | 4 | |
| Moss Vale Alexandra Plat | 00 1-22 | 8 | 3 | |
| Nossvale Ctge. | | | 32 | |
| Mosavale House | | | 2 | |
| Mosaview Cotts. | | * | 4 | |
| Mount Ellen Farm | | | 31 | |
| Mount Harriet House | | | 4 | |
| Mount Harriet Lodge | | | 4 | |
| Mount Fleasant | | 8 | 4 | |
| Mount View | | 42 | 4 | |
| Muirhead Cottages | | 15 | 4 | |
| Murray Villa | | 69. | di. | |
| Myneniailing Farm | | 626n ¹ | 4 | |
| Myrtle Bank, Auchinairn | Rd., | 12 | 6 | |
| MoDuff Cottage | | 626 ^A (2) | 32 | |
| MoLean Place | 1-16 | 45 | 31 | |
| N. | | | | |
| New Blackhill | | 626a ¹ | 1 | |
| Netherhouse Farm | | 626 (2) | 5 | |
| Netherles; Crosshill Ro | ad Lengie | | 5 | |
| Neuk Cottage | | | 1 | |
| New Tenement | (10B) | 626a ¹ | 2 | |
| North Caldercuilt Farm a | | | 4 | |
| North Holm Lodge | | 626 ^A (2) | 2 | |
| Norwood | | tr. | 4 | |
| 0. | | | | |
| Oakbank | | 625 ^{A(2)} | | |
| Oak Field House | | 0/20 | 2 | |
| | | | | |
| Ochiltree | | 626a ¹ | 4 | |

14.0



| 15. | | | |
|-------------------------------|-----------|-----|-------|
| Street, &c. | Reg.Dist. | No. | - |
| Old Toll House | 626a(2) | 4 | - 12 |
| Orangefield Cottages | 12 | 4 | |
| Osborne Cottage | | 2 | 10.14 |
| P | | | |
| Parkburn | 626n(1) | 2 | |
| Parkhillhead Farm | | 4 | |
| Parkvale | | 4 | |
| Park View Villa | * (2) | 2 | |
| " V111a | 82. | 2 | |
| Peathill Farm | 7 | 5 | L |
| Persley Den | | 4 | |
| Playknows Cottage | | 1 | |
| Police Office | | 2 | |
| Pomona | 11 | 4 | |
| Post Office | | 32 | |
| * " Private House | 17 | 4 | |
| Prospect Cottage | 17 | S | |
| Public Hall | | 2 | |
| " House Bollinburn | | 1 | |
| R | | | |
| Rahoy; Crosshill Road, Lensie | 626a(2) | 5 | |
| Railway Buildings | - 10 | 4 | |
| " Gottage | . 17 | 32 | 11 |
| * Cottages | æ | 31 | |
| " Cottage, Robroyston | " (1) | 7 | 1 |
| " Crossing Cottage | " (2) | 32 | |
| " Huts | " (1) | 2 | |
| Regent Square 1-17 | - | 5 | |
| Roadhead Lodge | | 2 | |

HANICK 7700

A CONTRACT OF

4

7

(2)

" (1)

.

H.,

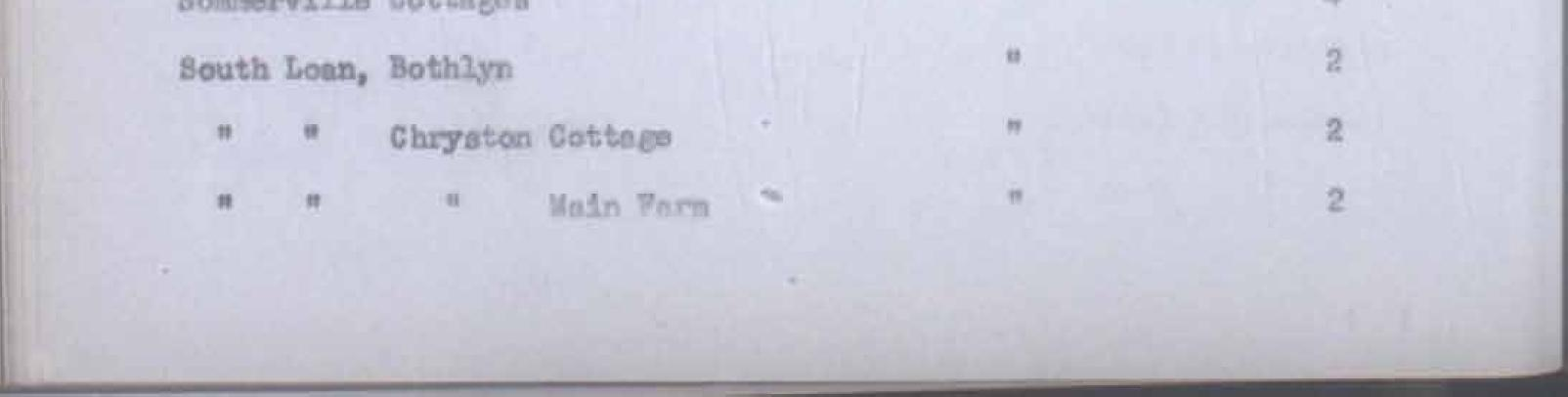
Robertsons Row

11

Rebroyston Cottage

Farm


| | Down Think | No. |
|-----------------------------------|------------|-------------|
| Street, &c. | Reg.Dist. | 110.0 |
| Robroyston House | 626a1 | 7 |
| Rochedale | п 2 | 4 |
| Rockbank | m - 1 | 4 |
| Rose Cottage | " 2 | 4 |
| " Villa | | 4 |
| Rosebank | e 1 | 4 |
| Rosebank Cottage | * 2 | le |
| Roselea | * 1 | 4 |
| Rosemount Cottages | # 2 | 2 |
| Rosetta | " 2 | 4 |
| Rowallen | 17 | 4 |
| Rowanbank | ** | 2 |
| | | <i>l</i> ş. |
| Rowandell (UNOC). | н | 2 |
| Romntree Cottage, Auchinairn Road | n -4 | 7 |
| Rushyhill Farm | 18 | 24 |
| S | | |
| St. Andrews Place 1-12 | 626a2 | 31 |
| Salisbury Cottage | - | 2 |
| Sanghs Farm | # 1 | 7 |
| School House | | 3 |
| Schoolfield House | | 3 |
| Shankamuir Farm | * 2 | 32 |
| Shaw Cottege | - | 2 |
| Sheelagreen | | 4 |
| Shiell Cottage | | 4 |
| Smith Terrace 1-7 | | 31 |



| 17. | | | | |
|----------------------------|---------|--|------|---|
| Street etc., | | Heg. Dist. | Noe | |
| South Loan Ellerslee | | 626 ^A (2) | 2 | |
| South Loan Penles | | | 2 | |
| South Loon Woodburn | | | 2 | |
| South Loch | | 626a ¹ | 4 | |
| Southview | | 626 ^A (2) 626 ^A (2) | 4 | |
| Southview Cotts. | | 626 ^A (2) | 2 | |
| Springfield Farm | | 626a ⁴ | 6 | |
| Springfield House and Cott | lage | | 6 | |
| Springfield Lodge, Auchins | drn Rd. | 0 | 6 | |
| Springfield Road | (3-13) | | 3 | |
| Springfield Rd. | 70-79 | | 6 | - |
| Springwell | | | 4 | |
| Stables | | | 2 | |
| Staneyets Cottages | | 626 ^{A(2)} | - | |
| Station House | | 626a ¹ | 3 | |
| Station Rd. Firbank | | 626 ^A (2) | 2 | |
| Station Rd. Tyresson | | | 2 | |
| Steps Cottage | | 0 | de . | |
| Steps Hill Farm | | | 4 | |
| Steps Hill-Tenement Priv. | Hos | | 4 | |
| Stone Cottage | | | 4 | |
| Store House | | | 4 | |
| Store Row | | | 4 | |
| Strowan | | | 4 | |
| Sunny Knowe | | | 4 | |
| Sunnyside | | | 4 | |
| Sunnyside Cottages | | | 5 | |
| 7. | | | | |
| Tantallon | | | 2 | |
| The Cottage | | | 31 | |

HANICK

NAME:



| Street etc., | Reg. Dist. | No. | |
|------------------------------|----------------------|-----|--|
| Thornbank | 626 ^{A(2)} | 2 | |
| Thornhill | | 2 | |
| Thornwood | | 4 | |
| Toll Cottage | 27 | 4 | |
| U. | | | |
| J.F. Manse | 626a ¹ | 4 | |
| Uris Land | 39. | 3 | |
| V. | | | |
| Verreville | 626 ^a (2) | 5 | |
| Victoria Buildings | 6263 | 5 | |
| Victoria Road 1,2. | | 5 | |
| Victoria Rd., Airedale | | 5 | |
| Victoria Rd. Albert Cottage | | 5 | |
| Victoria Rd., Anerum Cottage | | 5 | |
| Victoria Rd., Ardan | - | 5 | |
| Victoria Rd., Ardenlea | | 5 | |
| Victoria Rd., Ava | | 5 | |
| Victoria Rd., Baltic Cottage | 17 | 5 | |
| Victoria Ed., Benburb | 89 | 5 | |
| Victoria Rd., Berkswell | | 5 | |
| Victoria Rd., Bernary | e | 5 | |
| Victoria Ed., Ensworth | 62 | 5 | |
| Victoria Rd., Fernville | | 5 | |
| Victoria Rd., Gartnore | | 5 | |
| Victoria Rd., Glenbarry | | 5 | |
| Victoria Rd., Glenhead Lodge | | 5 | |
| Victoria Rd., Gowanbrae | 4 | 5 | |
| Victoria Rd., Highburry | | 5 | |
| Victoria Rd., Invershiel | | 5 | |
| Victoria Rd., Zanefield | 15 | 5 | |

5

5

11

.

1


Victoria Hd., Lanerield

Victoria Ed., Jersie Villa

Victoria Rd., Lewisville

| 19. | | | |
|--------------------------|-------------------|-----|-----------|
| Street, etc., | Reg. Mat. | No. | |
| Victoria Rd., Lochview | 626a ¹ | 5 | HANIC |
| Victoria Rd., Lowood | | 5 | 2 |
| Victoria Rd., Mar Villa | | 5 | Z'I CHE |
| Victoria Bd., Meadowpark | | 5 | 3. |
| Victoria Ed., Morlewood | | 5 | |
| Victoria Rdss Wilverton | | 5 | Care Care |
| Victoria Rd., Sherwood | 10 | 5 | |
| Victoria Ed., Snumfell | | 5 | 1 |
| Victoria Nd., Southfield | w | 5 | - |
| Victoria Rd., Sunnyside | | 5 | ALC: NO |
| Victoria Rd., Rathmore | ** | 5 | |
| Victoria Rd., Hoyston | | 5 | |
| Victoria Rd., Tantallon | | 5 | |
| | | | |

Victoria Road, Westfield Victoria Ro., Willowbank Victoria Terrace Viewfield. Vienforth Vista War avertree Weir's Place, Auchinairn Ed. Wellwood. Westmount Wast Muckeroft Furm Wester Auchinloch Wester Auchinloch House Wester Balauildy Farm Westernill Form Wester Lumlooh Farm



| | r | | | |
|----------------------------|----|----------------------|-----|--|
| | | 20. | | |
| Street, etc., | | Rog. Dist. | No. | |
| Whitehall Avenue | 8 | 626 ^{A(2)} | 4 | |
| Whitehill Avenue Hagel bar | ik | 17 | 4 | |
| Whitehill Farm | | | 4 | |
| Whitehill Villa | | | 4 | |
| willowbank Cott. | | | 31 | |
| Woodbine | | | 2 | |
| Woodburn Gott. | | R | 4 | |
| Nocdend Cottages | | | 1, | |
| Woodhall | | 626a ¹ | 2 | |
| Toodhead Farm | | 626 ^A (2) | 4 | |
| Woodhead House | | | 4 | |
| Woodhill Cottage (Unco). | | 626a ¹ | 4 | |
| Woodhill Farm | | - | 4 | |
| Codneuk House | | 626 ^{A(2)} | 37 | |

A CONTRACTOR OF THE OWNER

31

31

4

4

11

11

626a¹

Codneuk House Woodneuk Lodge oodside Cottage Woodside Cottages X.

Yew Tree

