


	*
NAME OF STREET, ETC. No. OF REAN, DIST. ENUMERATION BOOK.	1
abban Place 1-9 98 18	
do 2-4-	
abban Street . 18	
do 2-6. 18	
do. 14-22 . 18	
abban Gerrace 1-13 18	
do 4-14	
abbotsford derrace 1-23. 15	
do 2-24 15	
abertarff Road . 4	
Abertanff Road 4 Academy Street 1 9	
. 13 - 101	
. 2 - 58	
10 12-116	
achadh 1-3 31	
achbuie 1-3	
achullin 31	
achivraid Farm. 27	
and Villas 182	
albert Blace 1-7 11	
. 2-8	
albin Ignare 1-5	
. 2-6	
albyn Place 142	
alexander Buildings 1-4.	
4-6	



Anderson Street 1-3 22 24 20 1.1 20 $W_{\rm gas}$ 20 1. annfield Road 1-3 4 10 4 8.4 (4.8) 10(G 24 unnambered $\mathcal{T}_{(\Phi)}$. 1

(2579) WE 5205-7 1000 8/25 M & O Ltd C 30 NO. OF ENUMERATION BOOK. No. OF NAME OF STREET, ETC. REGN. DIST. 2 ardconnel Street 23-25 98 5 ardconnel Terrace 1-21 15 15 Re 3 Ardlansour Villas 1-3 20 18 Ardross Lane (Φ_{k}) 14 andross Place 1-3 $\Xi_{1}^{(1)}$ 14 ž. ardross Street 1-9 14 84 . " 11-19 13 unnumbered 88) 4× ×4 14 14-18 24 14 3-9 . Jerrace 1.0 14 2-10 18.82 40 8% argyle Street 6 8.6 1-57 2.4 12-50 4 1-5 Terrace 12. 10 14 2-4 asglum Cottages etc. 10.00 (7.17) 12 attadale Road 30 12. Quetnorie 31 98 Balbeg Balchraggan 1-7 Balcraggan Buildings 1-9 " 2-10 31 6 14 1 2-10 29 * Baliefeary Road Balis Buildings 3-5 " " 2-4 Sec. 2.4 14 13 Ballifeary Lane . × " Road 13 100 Balloch Farm "Village 22 10.000 22

NAME OF STREET, ETC.	No. ov Regn. Dist.	NO. OF ENUMERATION BOOK.	3
Balmain Street	98	16	
·· · 3	÷	16	
a 11 2-4		16	
Balmore 1-5	t.e	31	
" Farm House été		26	
Balnacraig		30	
Balnafeltack Farm	ar.	28	
Balpatrick House eli		29	
Balvonie Faim House etc	- 39	26	
Balvonie House		25	
Balvraid	ñ e	22	
0 0 0			

Bank Street 2-20 12 28 Baron Vaylors Lane 192 $\Phi_{\rm p}$ q. . . 8 - 32 117 Barracks (Gameron) 18 11 Beaton Lane 5-13 11 * * 2-4 11 12. Beanfort Road 4 14 48 24 Beechwood Farm House etc 23 82 Bellevue Villas, blachnaharry 11 21 Bishop Road 13 14 Blackfold 30 41 Blackhill etc. 11 22 Blackpark 22 $\mathcal{X}_{\mathcal{M}}$ Blackwood Leys 26 10 E 14

Blind Institution 3 Boghain eli 23 64 Blackon Farm 26 80 Bricedale 18 . . 40 2 12 196 Broadstone Park 192 and unnumbered 10 1. . . resembered 24 19

(10779) W1 5305-7 1900 8/22 M-h G 144 12 30 NO. OF NO. OF NAME OF STREET, Erc. ENUMERATION BOOK. REGN. DIST. 4 26 98 Brookside 142 26 Brookvale 192 20 Brown Street 1-37 34 20 =1 . . 2-24 13 1 Bruce Gardens 28 Bruichnain Farm etc. 14 2 Burgh Police Office Burn Road 142 34 26 $\mathbb{R}^{m_{1}}$ 31 14 Burnside 192

33 98 -Cameron Barracks (see also Barracks) 17 11 -Cameron's - Close 1-3 17 41 18 -banal Bank -brane bottage 54 21 " Office Buildings 20 21 18 " Side 24 -Carlton Terrace 1-3 41 24 11 1. I. 2-4. 31 11 Carplich 1-10 18 14 -Carse Farm 18 Sec. " House 18 26 " Road 24 2 -Castle -Court 1-5 2-6 1.15 26 $T \in \mathcal{L}$ Heather 12 Lodge Street 1-105 2 32E11 3 10 15 2 80 .. 26-106 10 . 2 1 Whynd 88+10 10 2 11 *5 112 23 -Castlehill 1. 2 -Castle The 18160

No. or NO. OF NAME OF STREET, ETC. ENUMERATION BOOK. REGN. DIST. 5 Cawdor Road 98 24 -Calt Street 3-15 16 21-33 16 Sec 2-4 16 81 4-16 17 ar. 2-18 16 T. * to Chapel Street 1-37 11 Ne -4-8 10 2. 14-16 8 $\mathcal{F}_{\mathcal{F}_{1}}$ 20 -34 1.00 Chapelton 11 22 Charles Street 5-57 5 $P_{M'},$ 2 - 54 2 15 Charleston Cottage etc. 29 12 Chisholm's Close 2-4 12 17 -Church Place north 1-3 11 11.7 11 8-10 10 -Church Street 3 - 113 12 10 26 - 40 10 1 A. 50-114 10 10 - Gitadel Rose - Bottage 8 tre -Clacknaharry 21 301 -Clarence Cottages 142 26 144 - Boast Guard Station 20 11 -Contin Lerrace 1-5 14 14 a 11 14 Carlo 2-4

SPE

-Cortofoyness 31 Gradlehall 23 $N(\theta)$ -Graigatin 3 --braigphatruig Farm -brown avenue 28 1.2 4 6.4. -Grown Drive 14 3,4424 -Grown Street 2-38 and 3-59 8.... 6

(2379) WE 2205-7 1000 S/28 M R G Ltd I 39

1.84

6

NAME OF STREET, ETC.

No. OF REGN. DIST.

98

18

15

19

ti.

4

11

|WW|

NO. OF ENUMERATION BOOK.

6

25

25

4

26

22

9

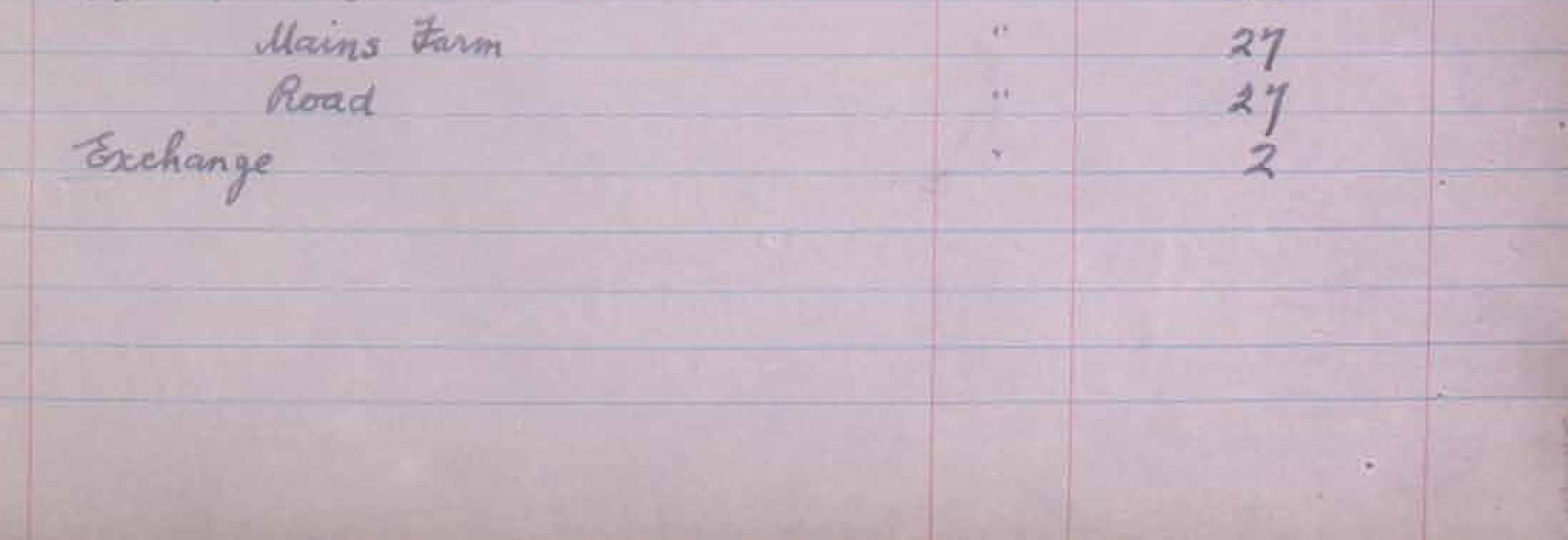
-brown Terrace 1-2-3 -bulcabook Mills et: Village -bulduthel Road 1-5 and 4-8 manumbered

School House de.

Culloden House etc - Cuthbert's - Close

98 29 Dalneigh Farm 30 Dalreach 14 Damfield 15 24 Road \$1 Daveron Street 2-6 45 14 Davis Square 1-7 and 2-10 fi 25 10 Dell of Inches 17 Dempster Gardens 18.01 5 16.4 Denny Street 1-7 14 9-19 18.5 27-31 5 48 4-36 6 14 2 Deveran It - see more Laberon St Diriebright Road 24 64 13 Dochfour Drive 10 30 84 Farm etc Dochgarroch Domnailn 30 64 27 1 Dores Road unnumbered 14 27 do 50 Douglas Row 3-23 2-24 24 C.

No. op NO. OF NAME OF STREET, ETC. REGN. DIST. ENUMERATION BOOK. Drakies Farm Druid Temple J-6 Drummond Farm etc 98 22222 26 80 Drummond Road 293 Nr. unnumbered In 24 Drummond Street End Drumnossach Farm 269 - $\mathbf{x}_{\mathbf{p}}$ 100 \$2 Duff Street 3-25 14 d_{ij} 2-4 16 80 - 18-24 16 15 Dunabban Rond 1-3 18 16 Villas 18 4.4 Dunain Park 30 3.61 Duncraig Street 1-11 15 4.2. 2-10 15 -(unnumbered) 14 1.00 Dyers bourt 3-5 and 2-4 15 - 10 Easter Plack Park Farm 98 28 Castgate 17-65 14 3 6-48 18.8 54 - 80 4 41 Elmwood 26 44 Essich 1-5 2 2 26 100



(2379) W1 5000-7 1000 8/21 M 5 G Ltd G 50 NO. OF No. OF ENUMERATION BOOK. NAME OF STREET, ETC. REGN. DIST. 8 15 Factory Close 1-3 Street 1-19 and 23 Fairfield Lane 5-25 and 2-24 Road unnumbered 98 11 $\mathcal{A}_{\mathcal{I}}$ 15 TI. 13 17 14 1 it 100 16 3p 20 14 41 21 Fenton House 14 Fife Terrace 1-4 and 2-8 144 Fraser Street 1-13 16 2-12 17 15-Glose 1-3 and 4 11 Friar's Court 1-3 and 2-4 12 3-23 Lane 11 4-28 ÷K. 11 14 1-43 and 2-38 Frian's Street 18 Frier's Olace 1-5 and 2-6 . 17 98 George Street 1-19 and 8-16 19 Gilbert Street 1-24 conseque. 14.1 14 Gladstene Mare 1-9 and 2-10 3 15 Street 4 2.8 Jerrace 5-11 and 4-6 unnumbered 184 Glebe Street 1-19 and 2-18 Terrace 1 2 + 3 18 14 18 Glenalbyn bottages Glendale Place 1293 24. 26 Glendruid House etc Glengarry Mansions 12+3 5

NO. DF NO. OF NAME OF STREET, Erc. ENUMERATION BOOK_ REGN. DIST. G Glengarry Villas 1,2#3 2-4 13 98 13 14 Glenurguhart Road unnumbered 13 11 do 29 U. Gordon Place 1 + 2 Gordonville Road Gordon Terrare 29 $|V_{el}|$ 10 4 15 Grant Street 9-55 19 100 6-58 20 -16 Grant's blose Hotel 350 Green Row 586 22 Greenhill Furace 1-5 and 2-4 10 -Greig Street 3-17 16 1.0 unnumbered 15 4.6.1 16 10 do Grave Lerrace 1-3 and 2-6 1.3 Gruman Street 47, 49A 10 140 Hamilton Street 13-21 98 2-12 Harrowden Road 17 10 Hartington Mace 1-3 and 2-4 15 转 Haugh Park 11 100 Road 1-73 6.6 Haven The 26-68 Hawthorn Villa. 10 26 High Street 5-41 12 3 18 - 52 1.00 Highland Orphanage 1.00 21 26 1

(2379) WE 5205-7 1000 8/28 M & G Ltd G SD NO. OF No. OF NAME OF STREET, ETC. ENUMERATION BOOK. REGN. DIST. 10 3 98 Hill Place 1.2,344 6 N. Street 1-51 5 21 4-26 3 n Jerrace 12-36 26 Hilton Cottage Farm etc 1. 26 A. Village 1-6 Holm Mills 26 ٩. 27 194 18 Huntly Place 1-11 and 2-10 Street 3-5 und 15-35 34 15 1 16 43-13 4. 15 84 4 - 8 and 14 - 36 16 100 40-14 15 Terrace 1-7 and 2-8 20 98 India Street 1-11 and unnumbered 9 Inglis Street 7-25 1961 2-4 Innes Street 3-17 and 2-18 $A_{\rm min}$ 18 Inver Villa 44. 32 -Inverness District Usylum 34 Pourhouse 1.88 27 Island Bank ----Jumaica Street 1-5 20 98

NO. OF No. OF NAME OF STREET, ETC. ENUMERATION BOOK. Reen, Dist. 14 Kennedy's Close 98 15 Henneth Street 1 und unnumbered 14 84 unnumbered 15 10,01 16 do (a_{ij}) 20 do 17 Hessock Farm de. 20 Road 20 (θ) Hilchurn 27 $|\mathcal{T}_{\mathcal{T}}|$ Hing Street 3-9 und 41-63 and 19-39 15 $M_{\rm F}$ $\tilde{\pi}_{\rm BC}$ 16 13-83 4-46 15 4

66 - 78	1996	16
Kings Lane 8 and 9	- 4.4	15
Kings Lane 8 and 9 Kingsmill Road 2-12		5
16-18	-	6
24-46		4
unnumbered	~	24
Hinmylies Farm House		29
Kintail Mansions 243		5
Hnockie Villas 142		26
Knocknageal		26
La Bloche	9.8	24
Ladies Walk	10	1

31

30

6

29

29

28

26

48.

24

44

19.81

1.1

44

*

Ladysain Lugnalean Laurel Fernace 1 and 2-4 Leackin broft Old School House Road Leanach Cottages 192

(11179) WE 5305-7 2009 A.T. M.A. C. LAN G BO NO. OF ENUMERATION BOOK. No. or NAME OF STREET, ETC. REGN. DIST. 12 26 98 Leys Mur 192 Lochalsh Road 14 19 430 18 unnumbered 11 30 100 Lochend 4 Lochyorm 142 t_{i} 31 Lochlait 1-4 14 Lombard Street 1-13 64 2.6 4-12 12.00 Longman Road Loval Road unnumbered 36 ... do 21 Low Street, Blachnaharry, 1-13 11 21 4-14 30 Lower Dunain 1c 20 Lower Ressock Street 3-35 1000 20 4-38 16 23 Lower Muckorie 100 26 Lower Slack Buie ,946. 8 Lyons - Court 19+2 29.1 98 MacDonald Street 1-5 2-16 Machregor's Buildings 15 McIntork's Close 2-6 14 G_{i} McLeun's Close 1-4 2-8 10 20 Madras Street 1-39 1.1.64 20 2-36 14 Mains of Holm Farm Manse Place 3 24 - The second sec 24 8 2-10 composition

No. or NO: OF NAME OF STREET, ETC. BEON. DIST. ENUMERATION BOOK. 13 Margaret Street 15-14 odd 98 8-18 even 4 10 Market Brae 1-9 odd 3 4.4 2-22 even 3 3.5 Mary ann bourt 5-9 odd 14 10 4 - 8 even 14 (A, p)at a May Court 1-33 odd 14 (\mathbf{T}_{i}) 2 - 34 even 14 $|T_{F_{i}}|$ Maybank 1-3 Mayfield 27 See. 24 12.3 Road unnumbered ${\mathbb F}_{\mathbb F_n}$ 4

11	9
EZ.	4
	28
	21
*7	21
xi	4
8.1	24
12	4
	4
	4
17	29
17	23
17	24 -
¢1	4
18	7
	k/ x** #

12

47

 $|\mathbf{f}_{i}|_{\mathcal{F}_{i}}$

 $|W(\bar{q})|$

 $(\mathbb{R}_{\mathbb{Z}})$

 $\mathbf{x}_{\mathbf{0}}$

+ 2

24

4

7

18

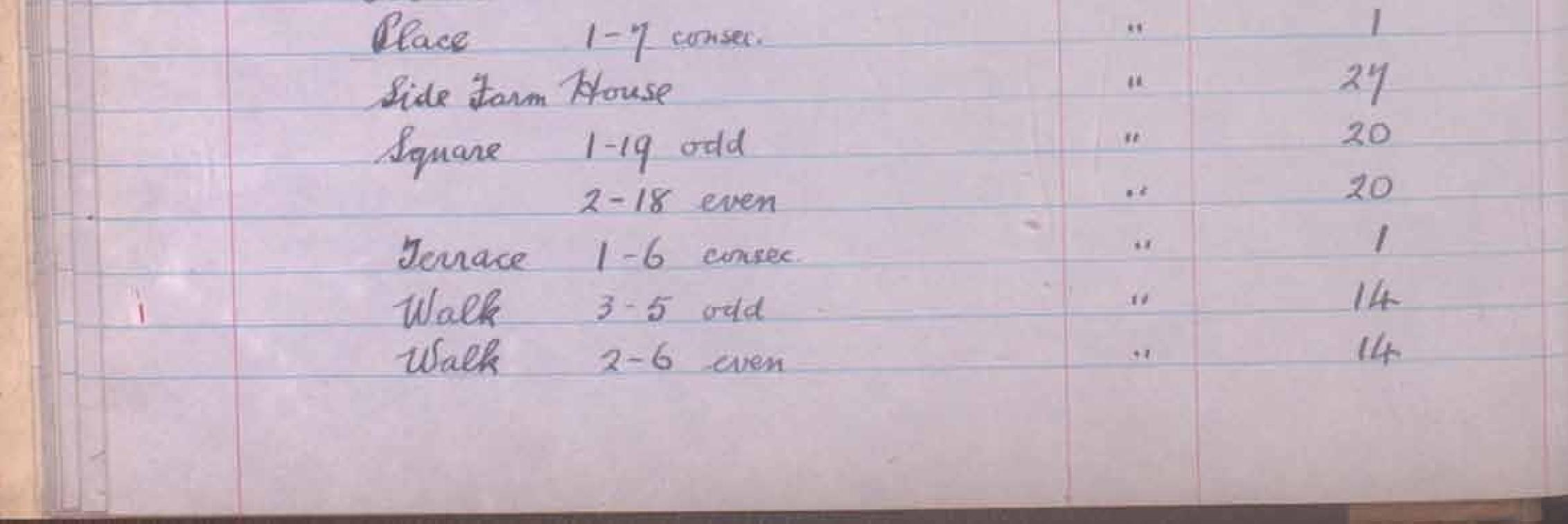
22

25

Milton Gulcabock

Jernace 1-5 odd

(2379) WE 2205-7 1000 8/23 MEA G Ltd. G 38 NO. OF No. OF NAME OF STREET, ETC. ENUMERATION BOOK. REGN. DIST. 14 22 98 Milton Farm etc 25 (12) Milton of Japs Model Lodging House - Grant Street North Church Place 20 1 B 24 11 26 26 Sec. Monaliadh House 13 Montague Row annumbered 180 4 Muisfield Road " und 192 40 21 Muistown Mains 1.11 14 Street unnumbered 21 16 ++ 1-13 odd 14 18.6 1- 17 odd 14 $[\mathbf{x}]_{\mathbf{x}}$ 2-4 even $[\mathbf{E},\mathbf{F}_{i}]$ 8-40 even 16 6.5 Munro's Land Murray Place 100 1- 5 odd 11 2-4 even COMPAREMENT. - Argen star. and the second 20 Nelson Street 101 3-45 odd 20 80 12-48 even Ness Bank 1-24 odd 10. 2-26 even 101 24 6.8 -Castle 27 S.F. Islands



NO. OF NO. OF REAN DIST. ENUMERATION BOOK. NAME OF STREET, ETC. 15 Nethy Cottages 1+2 New Jarbet 98 18 24 $\frac{1}{2}$ Newfield Alace Newton of West Leys Noble's Close 1- 7 odd 17 1.9 26 1.18 15 11 2-6 even 15 24 North Church Mace 1-3 odd 11 (De: 8-10 even 4.1 * 1 12.00 2.4 1100 10 10

Oaklands	98	24	
Oaktree Cottage 182.		26	
Oakwood House	• *	26	
Old Edinburgh Road	**	4	
Oldtown 1-3	R *	26	
Park Row 1-5 correc.	98	6	
Parks of Inches		25	108
Paton Street 1-5 oud	6.5	1	
2-10 even	TE	1	1
Perceval Road unnumbered	t.e.	16	
do.	• •	17	
Perth Road do.		24	
Ring House & Rottinger	No.	18	

une nouse to boundages 10 16.41 Planefield Road unnumbered 14 44 Jernace 1-3 odd 14 $\mathbf{x}_{\mathbf{x}}$ 2-4 even 14 1.4 Police Office Porterfield Bank 1-13 odd 2-4 even 12 2 44 4 Road rinnumbered ** 4 100

(2379) W1 5205-7 1000 8/22 M/A O Ltd G BD NO. OF No. OF ENUMERATION BOOK. NAME OF STREET, ETC. REON. DIST. 16 98 Portland Race 1-3 odd 2-4 even 24 44 Prestonville 1-2 2 1.16 Prison (bastlehill) Oumpgate Street 3-15 odd 19 N. 19 11 2 - Ilt even 16 98 Queen Street 3:11:13 odd 16 125 19-23 odd 16 10 8 - 28 even IM Queen's Buildings 34 1-3 odd n. 2-4- even 10 48 Queensgate 1 - 13 odd 10 unnumbered 23 98 Raigmore House 23 56 Lower 1-11 odd Railway Buildings 11 100 2 - 12 even 21 -Cottage, School Lane 14.4 15 Terrare 1-3 consec. 3 84 Raining Stairs 1-9 odd 3 60 4-12 even 13 22 Rangemore Road unnumbered Reay Street 1?= 9? odd 10# 6 5 $\pi \in \mathcal{G}$ 18 Redfern Terrace 3-51 odd 101 n' 18 2 - 4 even 100 18 1000 Villas 2, 3, 4 23 64 Resaurie Cottage 23 Resaurie Farm House 14

NAME OF STREET, ETC.	No. of REGN. DIST.	NO. OF ENUMERATION BOOK.	17
Richmond Jernace 9.	98	17	
Rintoul 142		31	
Reverside Street 648 even	i.	11	-71
Rose Skeen Villa	£ *	18	105
Street 1-41 odd	.e.	8	
28-42 even 50+52 deven	14	7	
Roseberry Place 1-5 odd	24	1	
2 - 4 even	0	1	
Rosefield	<i>n</i> .	26	
Rosefield Ross avenue 172	8.	17	
unnimbered		17	

Choss's Glose 1-7 odd	17	19
2-4 even	* g.	19
Rustic Cottage 142	37.	14
0		

St. Uncent House	98	6
Salem House		24
Saphron Street unnumbered	Π×.	3
Schoolhouse Balloch Village	e	22
School Lane	14.0	21
Scorguie Farm		28
Screetan	#	22
Seabank Road 182	4.	24
Scaffield House	(eff	24
4 Devices and	5 A	23

Scaforth Mansions 142 Sea Loch House . 5 $|F_{i}|^{2}$ Shoe Lane 13-+15 odd 3 - 4 odd 2-12 even 189120 even

(2379) W1 5205-7 1000 2/23 MA G LAG G 20

NO. OF NO. OF NAME OF STREET, ETC. ENUMERATION BOOK. REGN. DIST. 14 98 Shore Street 1-37 odd 8 A 53-67 odd 8 18 4 - 44 even 8 44-66 even 125 Shuttle Lane 1-5 odd 9913 odd 11 .50 11 4-12 even 6.2 Simpson't Lane 1-9 odd 19 1.2 19 4-10 even 8.4 Smithtown Village South Kessock unnumbered 22 N Asia 20 p. 18 1.2 Inn 4 Southside Place 1-13 odd 110 4 (3) 2 - 14 even 4 unnumbered 184 Road 6 4.41 1-9 odd 4 3: 1-23 odd 6 11 4-10 even 4 15-12-18 even 13 Springfield Gardens unnumbered 10 ÷... 12 3 Stephen Street 42 1-3 odd 3 0.7. 2-4 even 3 Stephens Brae 1-3 oold 1.6.1 3 . . 2-22 even 22 $(\psi_{ij})_{i \in I}$ Stratton Jarm ele 17 86 Swan Lane 5-7 odd 14 98 Junnors Lane 1-15 odd 1ht-2-14 even . Tap Lane 4-22 even. Telford see nest p. 19 67

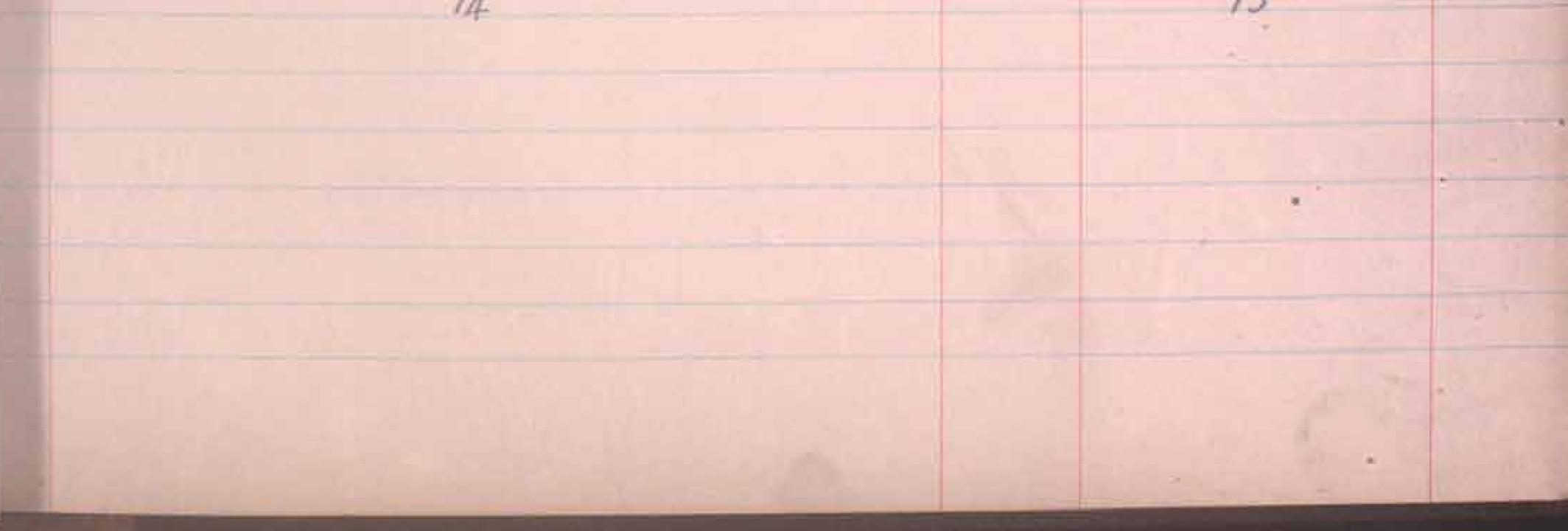
NAME OF STREET, ETC.	No. or Recy. Dist.	NO. OF ENUMERATION BOOK.	19
Telford Road 3-9 odd	98	19	
15 - 77 odd	11	18	
2-18 even	12	19	1.2.126
20 - 50 even	65	18	
12-96 wen	1. i	18	-
Street 1-27 odd	41.	17	
2 - 12 even		18	
42		18	
unnumbered		17	
Terrace 1-5 odd		18	
2 - 6 even	80	18	
The bastle (Bastlehill)	-	2	

the basile 1 Danienace 100 26 Haven 44 13 Square unnumbered (2, M)Thornbush Cottages unnumbered 20 $[0,\infty)$ Inn 20 10 Jollhouses Drakies etc. 23 88 Tomnahusich Bridge Cottages 29 (# Road unnimbered 29 4.91 14 Street 13-17 odd 15.30 14 23-57 odd $\mathbb{P}(\mathbf{x})$ 15 6-20 even 62 14 22-64 even 10 68-72 even 13 100 Jorbreck 27 1.1 Jorvean ile. 30 -. ... 8 Totland Place 1-9 odd 1.4 8 Townhall Buildings Jullock's Buildings 1-5 odd 2-6 even 2-10 even 8-18-2 14.4 5 6.4 5 1.5

(2078) WE 2205.7 1000 SALD MARCH 10 20 NO. OF No. of ENUMERATION BOOK. NAME OF STREET, ETC. REAN, DIST. 20 24 98 Union Road 1-3 odd 4 13-31 odd 1. 1. 4 12 2-34 even 10 Ac. Street 22-42 even 9 23-39 odd and Hotel 10.00 28 Upper Black Park etc $M^{(1)}$ 22 4.9 Blackbark 26 Drummond 1,2,3,4 11 30 40 Dunain 19 Kessock Street 5 - 51 odd 10.2 19 4.4 14 18 18-78 even 42 23 1. Muchorie 26 Slack Buie 142 14 26 Urray bottage 142 190 16 98 Victoria Buildings Gircus unnumbered 4 27 4 ye. Drive 4 24 Square 7-17 odd 2-16 even 12 18 11 Terrace 142 24 20 1-11 conser. at ${\rm Set}$ View Place 3-9 odd (6.3)4=10 even 24 19 Viewfield Farm Viewhill Farm etc 22 \$6 22 11 Viewmount -18 84 Violet-Cottages

NAME OF STREET, ETC.	No. or Reon, Dist.	NO, OF ENUMERATION BOOK.	21
Wallace Buildings Grown Street	98	6	
Wallace Buildings Grown Street Washington Court 2-4 wen		4	
Waterloo Place 4-42 even	-4	8	4.313
unnumbered	g t	11	
Wells Street 7-39 odd.	1916-1	17	
35	æ	17	
2 - 52 even	-	18	
West Balvonie	м	26	
West End Drummond	140	26	
Wester Black Park Farm	3.5	28	
- Westhill	át	22	
Retterne		23	

Whin Park 3-5 odd 23 $g^{(q)}$ 21 11 21 4 ii. Windmill Terrace unnumbered 20 310 Wood Bine 1-+2 26 4.5 Woodside bottage Millburn Farm etc 23 $A_{i}(\Sigma)$ 22 44 york Grescent 142 Drive 143 odd 98 10 2-4-even 160. House Church Street 10 -9 young Street 3-15 14 110 15 14 1965



1.00