		KTRKCALDY, F	TC.
Street, etc.		Reg. Dist.	No.
A			
Abbotshall Manse		442	12
" Road			14 & 15
" United Free Chur	ch Manse	17	13
Aitken Street		426	15
Albert Road		442	21
" Square, Dysart		426	6
Alexander Flace, "			5
" Street, "		**	5
Alexandra Street		442	24
Anderson Street		426	10
Ann Place		442	9
Argyle Square & Street		426	16
Ava Street		442	12
B			
Back Lane, St. Clair Street	t	426	21
" of Pottery		442	11
Balgeggie Farm, etc.,		426	1.
Balfour Place		442	19
" Street 1.	-51 (odd)	я	30
n n 67-	-89 (odd)		31
11 17 2-	-24 (even)	195	30
Balsumey Road	-187 (odd)		28
	-50 (even)		29
	-70 (even)	8	30
	-84. (even)		28
Balwearie Farm, etc.			40
DETMOSTIC Latin, 800.			

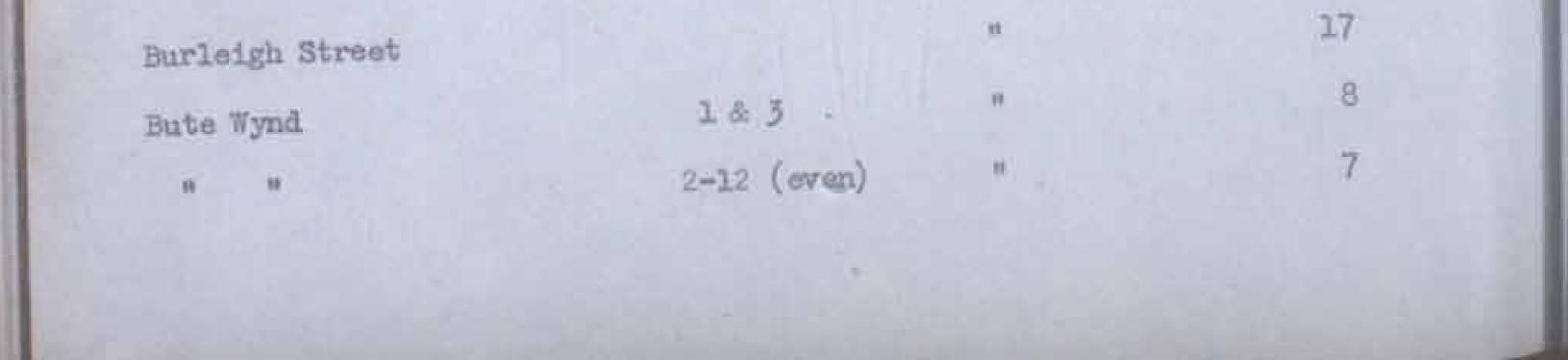
Bandon Avenue, Gallatovn

Bank Street, Sinclairtown

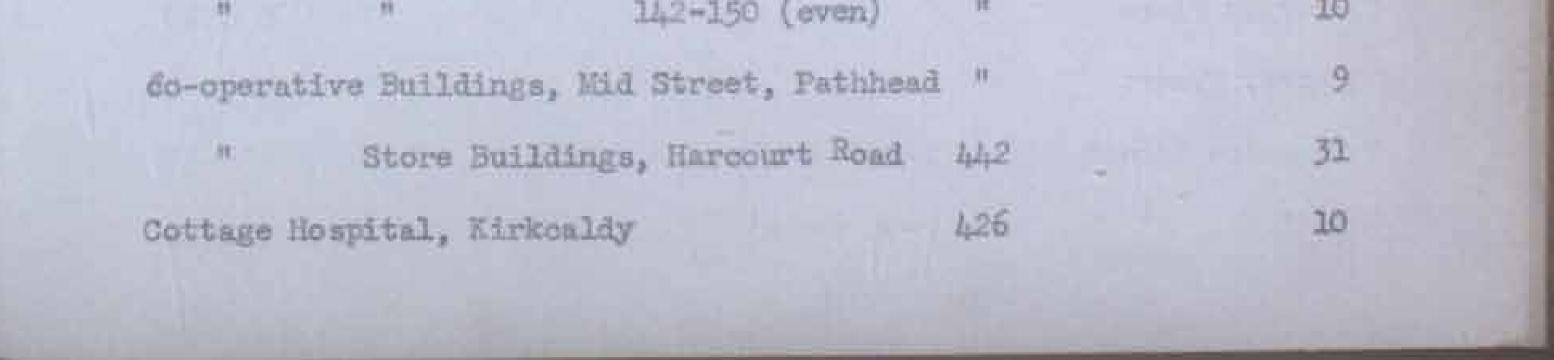
Bankhead

	2.	
Street, etc.	Reg. Dist.	No.
Battery Place	442	16
Bell Place	426	5
	442	9
" Wynd	11	15
Bennochy Avenue	12	41
" Houses	11	15 & 22
" Road	71	15
" Terrace Berwick Place, Dysart	426	5
n " Kirkcaldy	442	27
	38	13
Bethelfield Place		1.8
Beveridge Road Birrell Street	426	9
Wind	78	8 & 9

" " Wynd			
n n H Labour	Homes		.9
Blair Farm		Ħ	2
Bogie House, Farm etc.		442	41
Bogie's Wynd, Dysart		426	8
	2-8 (even)		9
	(19	2
Bogleys Farm			2
Bogwalls Farm		R.	2
Boreland Road and Far		11	7
Brachead House, Cottages an			
Bridgeton	1-79 (odd)	442	1
11	4-30 (even)	11	1
11	32-64 (even)	11	2
Broad Wynd		426	10
Brown's Close (Bridgeton)		442	1
Buchanan Street	1-5	н	9
11 13	4-30 (cons.)	11	B

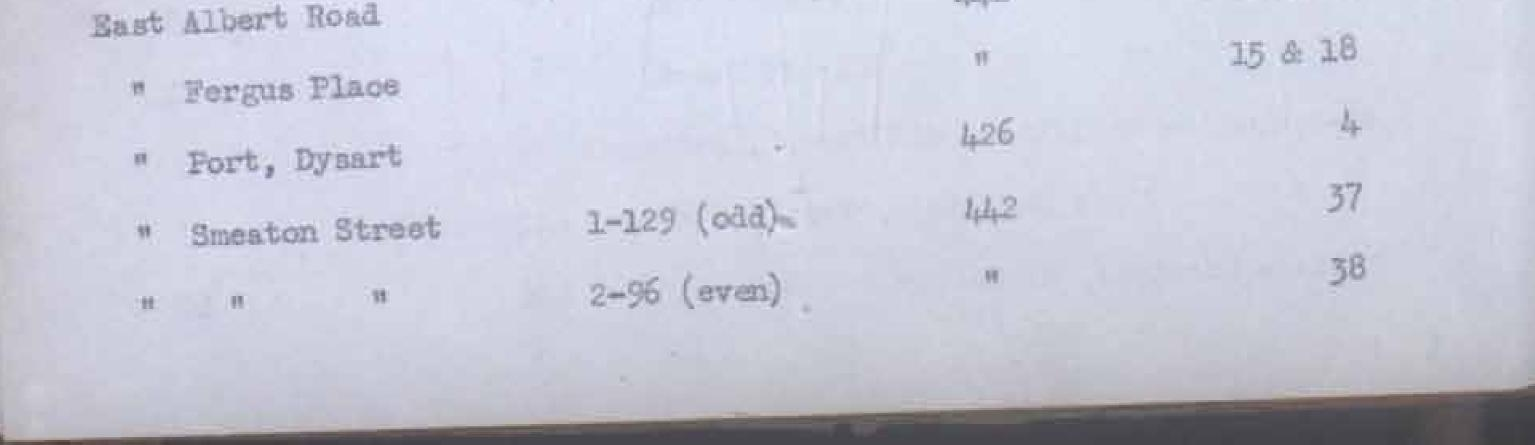


3				
. Street, etc.		Reg. Dist.	No.	
C				
Caps Hard Road		442	39	
Caravans, Pillans H.	all, Sands Road	a	8	
Carberry Farm etc.		426	1	
Carlyle Road		442	21	
Carse's Square, Dys	art	426	11	
Carwhinney			1	
Caymanas Terrace		442	30	
Chapel Village, Hour	se & Lodge		41	
Charlotte Street			16	
Chief's Close, Dysa	26	426	7	
Church of Scotland 1	Manse, Dysart	**	6	
Church Lane		442	19	
" Street, Dysa	et	425	10 & 14	
Clayholes Farm		н	2	
Coalgate, Dysart	Nos. 7 & 9		3	
38	Nos. 13 & 15		-	
28	2-16 (even)	15	3	
и. и	20-60 (cons.)	12	4	
Coal Wynd	3-23 (odd)	442	34	
11 H	37-43 (odd)		35	
н н	4-12 (even)	н	33	
" Yard		426	6	
Commercial Street	1-89 (odd)		8	
	No.169	17	9	
17 71	173-197 (odd)	12	10	
	2-64 (even)	tt	8	
н н	78-128 (even)	18	9	
	142-150 (even)	R -	10	



li.		
. Street, etc.	Reg. Dist.	No.
	442	16 & 20
Cowan Street, Dysart 1& 15-33 (odd)	426	4
8.06 (aven)		б
	442	38
a a Kirkcaldy	426 .	5
Cummings Place, Dysart		2
Cupar Road		
D		
	110	18
David Street	442	10
Dawson Place, Dysart	426	37
Den Road	442	
Denburn Place	. H.	37

Dobie's Close		420	
Doctor Muir's Farm		18	1
		11	16
Doctor's Row		442	18
Douglas Street		. 426	3
Dovecot Crescent, Dysart			39
Dunnikier Gardens, House	e, etc.	442	37
" Place		W	
" Road,	19-131 (odd)	11	27
11 12	No.2	.0	- 33
	12-142 (even)	11	36
	Unnumbered houses	11	39
17. 19	Ultituder	28	36
" Row		1.06	4
Dysart House, etc.		426	
# Road		п	4 & 10
	E		
		142	21 & 21



5		
Street, etc.	Reg. Dist.	No.
East Strathone Farm	426	1
Easter Balbeggie Farm		2
" Bogie Farm etc.	442	42
" Tough Farm, House		41
Edington Place & Road, Dysart	4.26	6
Elgin Cottages		8
Engine Brae	Ħ	3
E. C. Manse, Sinclairtown	11	14
Factory Road	426	9
" Square		17
Fergus Wynd	442	3 & 4
Fish Wynd	10	33
Fitzroy Square, Dysart	426	4
Flesh Wynd, "	12	7
Forbes Terrace	442	30
Forth Avenue	19	15
" " (North)		15
" " (South)	W.	15
" Road & Street, Dysart	426	3
Francis Row, Dysart	tt	2
Fraser Place, "	-	5
Fraser's Buildings, Nairn Street		8
G		
Garnock Lane	426	11
Gas Coys. Houses, Sands Road	442	6 -
" Wynd		7
Geneva Cottages, Dysart	4,26	8

Geneva Cottages, Dysart

George Street

Gillespie Flace, Sands Road

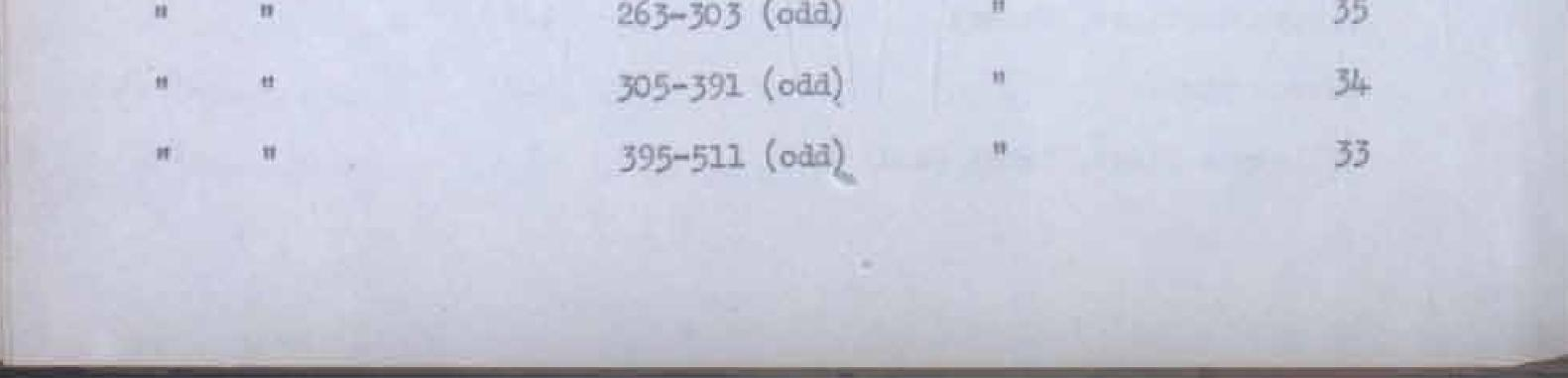
18

8

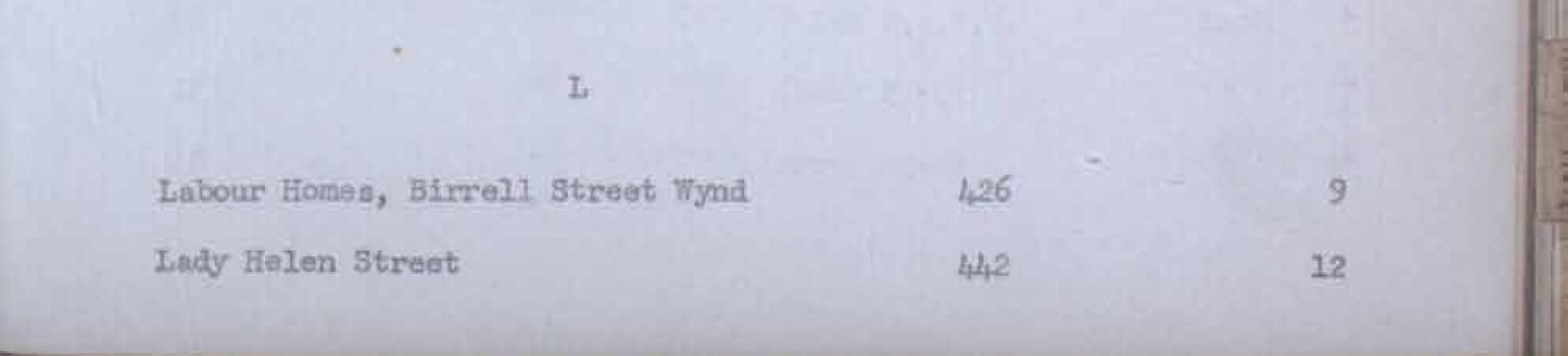
442

38.5

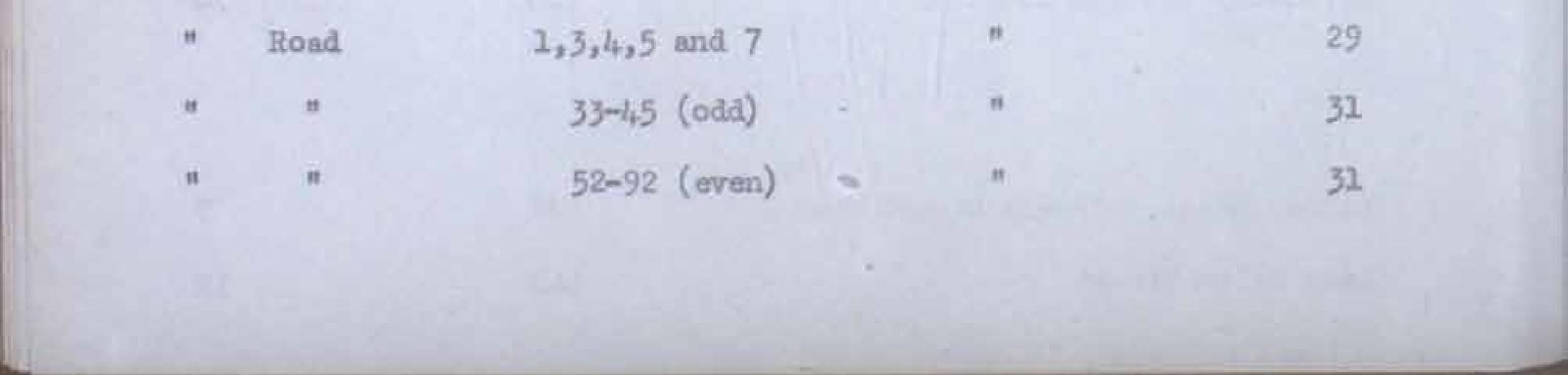
		6.		
. Str	eet, etc.		Reg. Dist.	No.
Cladney,	House, Bute Wynd		442	7
Glasswor	k Street	3-27 (odd)		16
	W	4-20 (even)		17
Glebe Pa	rk Street			26
Gow Cres	aent		-	22
Grantsmu	ir Farm etc.		426	ani 200 1 1 2
Greenhil	1 Place		442	2
	Н			
Harbour,	Dysart	1-3 (cons.)	426	3
	Head, Kirkcaldy	Unnumbered houses	442	32
Harcourt	Road		**	31
Harley 7	lerrace			36
Harriet			426	10
Hayfield		nnumbered houses	442	39
	s Square			6
#	Wynd		11	4 ≜ 9
Hendry I			77	22
Hendry'				8
	reet, Dysart	1-37 (odd)	426	4
18	81 18	43-99 (odā)		6
it.	11 11	-4-112 (even)	79	3
	" West End		442	13
W.	π.	2-38 (even)		17
	11	44-94A (even)	11	16
	-	104-252 (even)		20
48		266-424 (even)		32
. 18	=	3-57 (odd)		17
н	# -	89-259 (odd)		19
		263~303 (odd)		35



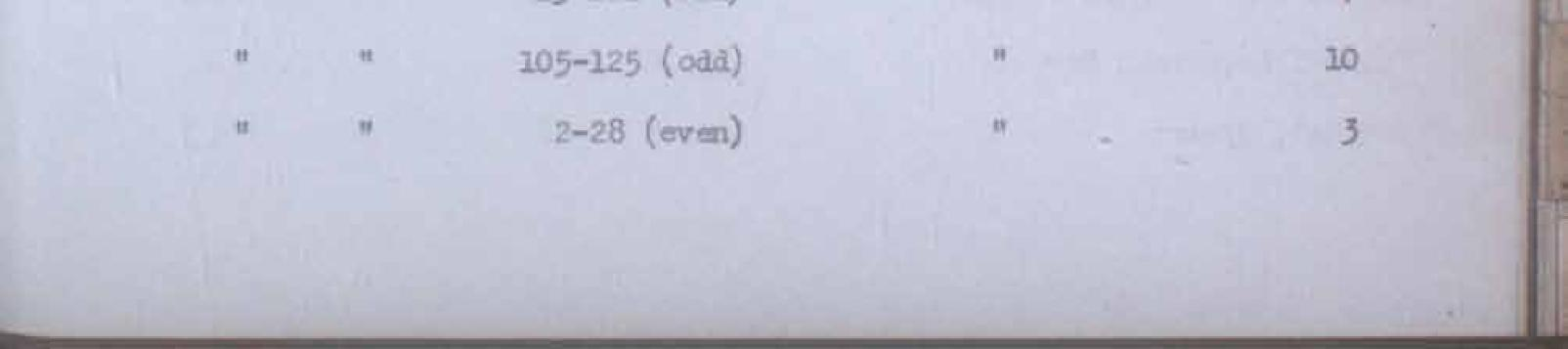
7		
Street, etc.	Reg. Dist	No.
Hill Place	442	35
Hill Street, Dysart	426	6
" " Kirkcaldy	442	19
" Wynd	*	19
Horse Wynd	17	2
Hunter Street		19
Hunter's Buildings, Sands Road	H	9
I		
Infectious Diseases Hospital, Dunnikier Road	442	36
Institution Street 1-35 (odd)	426	14
" " 37-91 (odd)	я	15
" " 4-36 (even)	W	24
" " 44 & 80-90 (even)		15
Invertiel Parish Manse	442	5
" Road & Terrace		1
" United Free Manse		1
J		
Jacob's Ladder, High Street	442	17
James' Grove	#	12
John Street	#1	29
Johnnie Marshall's Loan		39
Junction Road	426	13
X		
Kidd Street	426	12
Kirk Wynd	442	19
Kirkoaldy Cottage Hospital	4.26	10



	8.,			
	. Street, etc.		Reg. Dist.	No.
	Lambswell		442	40
	Leslie Terrace		426	1
	Lina Street		442	29
	Links Street	5-125 (odd)	**	10
		135-219 (odd)		11
	н п	223-299 (odd)		5
	18 17	2-56 (even)		.6
		60-74 (even)	11	7
	11 11	78-144 (even)		8
	81 81	148-248 (even)	1	9
*	п п	252-276 (even)	* /	4
	11 11	286-328 (even)		. 3
	Lochty Bridge Houses		426	2
	Lorne Street		52	13
	Loughborough Road		IT	14
		Mc		
	McConnochie's Buildin	ıgs	442	27
		M		
	Malcolm's Wynd		442	33
	March Street		426	13
	Maria Street	all except No.50	442	25
	42 .29	No.50 only		24
	Marine Square		-	7
	Market Street		T	20
	Maryhall Street			24
	Matthew Street			27
p.	Meldrum Place			13



9		
Street, etc.	Reg, Dist.	No.
Mid Strathone Farm, etc.	426	1
Mid Street, Pathhead 1-83 (odd)	11	8
" " 83-127 (odd)	17	9
" " " 127-149 (odd)	28.	10
" " " 8-118 (even)		7
" " " 128-156 (even) -	N	10
Mill Street	442	3
" Vennel,	n	24
Millie Street	426	10
Milton Road	442	11 & 12
Mitchell Place	426	8
" Street 1-35 (odd)	442	26
" " 10-28 (even)	- 11	35
Mitchelson Farm, etc.	426	1
Montgomery Street	44.2	29
Mountpleasant, Victoria Road	17	22
Muirtown Farm	426	2
Minro Street	44-2	12
Murray Flace		12
" Terrace		30
Muttonhall Colliery Houses	n	39
" Farm, Dairy etc.	17	41
Myregornie Farm, etc.	426	1
N		
Nairn Street	426	8
Neilson's Square, Hendry's Wynd	.442	8
Nelson Street		27
Nether Street 1-11 (odd)	426	3
" " 15-101 (odd)	M	7



	10.		
. Street, etc		Reg. Dist.	No.
Nether Street 12	-92 (even)	. 426	7
# # 98-	-104 (even)	*	10
New Row, Dysart			2
Nicol Street 1.	-77 (odd) -	442	13
и и	-56 (even)	**	14
# # 92·	-110 (even)	π	14
Normand Road, Dysart		426	5
Normand's Land			9
North David Street		442	18
" Strathore Farm etc.		426	1
Novar Crescent		442	12

0

Octavia Street	5-49 (odd)	442	30
	59-69 (odd)	11	31.
	2-22 (even)		30
Old Coalhill Place		426	6
Oliphant's Terrace		442	33
Orchard Lane & Place		426	6
Oriel Road		442	15
Orr Mills Farm		426	2
Oswald Road			16
" Wynd	1-17 (odd)	442	19
	6,16 and 26	11	35
Overton Farm etc.		426	12
" Road	all except No.20	11	12
n n	No.20 only		13
	P		

442

426

-

11

4

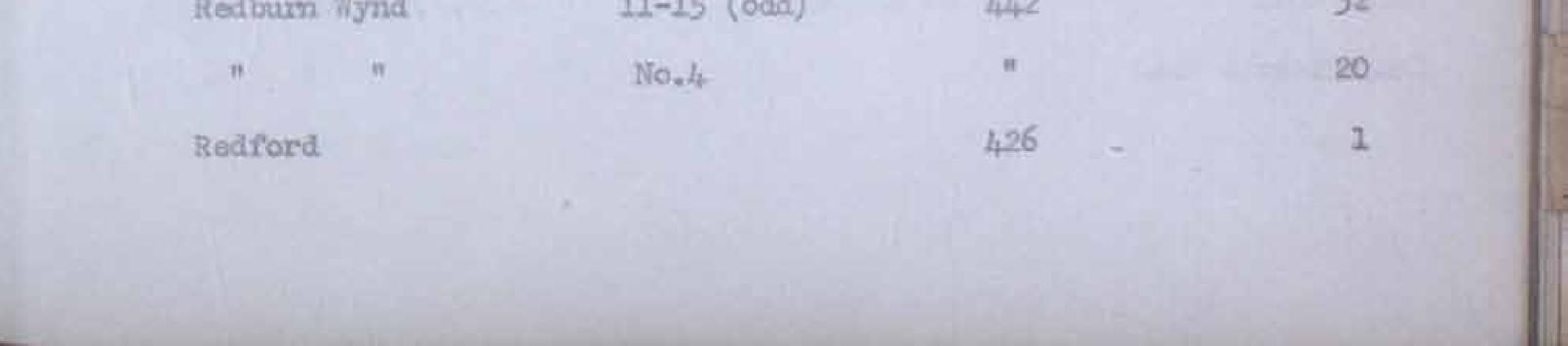
10

3 .


Page's Pend (Heggie's Wynd) Palm Villa, Links Street

Pan Ha', Dysart

11.			
- Street, etc.	Reg. Dist	No.	
Park Place	442	18	
" Road	426	11 & 16	
Parkview Cottages	442	14	
Paterson's Buildings, Sands Road		9	
Path Houses & Place	426	7	
Pathhead U.F.C. Manse, Loghborough Road	iii.	14	
Philp's Close		8	
"	19	7	
Fillans Buildings, Sands Road	442	7	
Pool Lans	4.26	17	
Pottery Road	442	11 & 12	
" Row	426	16	
" Street		16	
Pratt Street odd numbers	442	5	
" " even numbers		3	
Prime Gilt Box Street		27	
Q			
Quality Street, Dysart 1-7 (odd)	426	4	
" " " 33-45 (odd)	-18	6	
" " " 10-28 (cons.)	н	4.	
" " " 30-34 (even)	л	6	
" " Lower, Kirkcaldy	442	13	
R			
Ramsay Road	442	5	
Raith House, Gardens, Lodges, etc.	11	40	
Randolph Road	426	17	
Rectory Lane	н	3 & 4	
Redburn Wynd 11-15 (odd)	442	32	



12,				
Street, etc		Reg. Dist.	No.	
Redhouse Farm, Dysar	t	426	2	
Reid's Court		442	6 .	
Regent Place			31	
Relief Street, Dysar	t	426	4	
Robb's Buildings, Li	nks Street	442	7	
Rodger's Close			34	
" Land, Links	Street		11	
Rosabelle Street		426	15	
Rose Street	11-35 (odd)	442	20	
	18-34 (even)	*	16	
Rosebank Cottages, V	ictoria Road	11	22	
Roseberry Terrace			22	
Rossend Terrace		426	7	
Rosslyn Street		" 16	& 17	
Russell Place		442	25	
	5			
St. Brycedale Avenue		442	22	
" Clair Place			2	
" " Street	5-63 (odd) -	426	10	
	73-255 (odd)		11	
11 11 II	8-86 (even)	11	10	
N N N	90-274 (even)		11	
" Mary's (High Str	eet)	442	33	
" " Place			36	
Salisbury Street	1-25 (odd)		30	
** **	1 49-95 (odd)		31	
	2-52 (even)	- 11	30	
11	72-104 (even)	12	31	
Sands Road	No numbers	" 4,6,7,8,9,16,	20	



13.				
Street, etc.	Reg. Dist.	No.		
School Brae	426	6		
School House, Junction Road		13		
Schoolhouse, Strathore Road, Dysart		1		
School Square, Dysart		2		
School Wynd	442	6		
Scott Place	11	19		
Scott's Buildings, Dysart	426	9		
Seaforth Place		17		
Shawsmill	442	40		
Shore, Dysart	426	3		
Sinclairtown E.C. Manse, Viewforth Street		14		
Skeaoway Farm, etc. Dysart	28	1		
Smeaton Houses, etc.	442	36		

Smeaton Road		426	13
Smeaton Street, East		442	37
Smeaton Street, West		11	38
Smith's Terrace			25
Somerton Row	1-3 cons.	**	36
South Row	1-27 (odd)	426	16
South Street		W.	3
Southerton		442	14
Spencer Place	1-9 cons.	426	8
Stark's Land		442	20
Station Road, Dysart		426	5
Steedman's Square		442	8
Stein Place, Dysart		426	8
Stewart's Place & Lan	0	442	34
Stock's Buildings			18
Strathearn Road		426	13

1.14

.....

82

W.

442

7

7

17

15

18

Strathore Road & Farm

Sunnyside

Sutherland Street



	14.		
Street, e	to.	Reg. Dist.	No.
	т.		
Templehall Farm, et	D	442	41
The Close, Boreland	Road, Dysart	426	2
Thistle Street		442	16
Thornton Terrace		426	1
Tolbooth Street		442	20
Torbain Farm			40
Tough Row			41
Townhead, Dysart		426	4
Townsend Creacent		442	21
Townsend Place	5-51 (odd)		21
	4 & 22-34 (even)		21
	36-54 (even)		35

Landing to make				
U.F.C. Manse,	Abbotshall		442	13
U.F.C. Manse,	Invertiel		11	1
U.F.C. Manse,	Pathhead		426	14
U.F.C. Manse,	Windmill Ro	had	ŧŧ	17
		V.		
Vennel			442	3
Victoria Gard	ens		10	21
Victoria Road		9-117 (odd)	#	23
п п	133 and	unnumbered houses	8	21
		30-62 (even)		22
Victoria Stre	et, Dysart		426	2 6: 3
Viewforth Str	eet			14
Volunteers'-G	reen		442	17



15.		
Street, etc.	Reg. Dist.	No.
Watery Wynd 1-5 (od	1d) 442	5 & 11
Weavers Row, Dysart	426	6
Wenyas Buildings	442	13
" Close, Dysart	426	7
Wenysafield	442	18 & 22
West Albert Road	**	21
" Fergus Place	10	18
" Mills		3
" Port	426	4
" Smeaton Street	442	38
" Strathone Farm	426	1

* Wynd	18	8
Wester Tough Farm, House	442	41
Westerlea	11	18
Whytebank House	n	27
Whytehouse Avenue	97	18
" Manaions	11	17 & 18
Whytescauseway		19 5 22
William Street	п	12
Windmill Road, Dysart	426	4 5 17
Wishart's Buildings, Nairn Street		8
Ŧ		
York Place, Gallatown	426	17
Young's Terrace	442	25

